

(IIII)



All "skip" lane lines were upgraded to 10' Profiled Thermoplastic Stripe per contract detail (next page). All Type A RPM skip lines were removed.

Reflector Markers (RM-5) shall be mounted every 25 feet on all new and existing metal quardrails except on Terminal Sections. For new guardrail installation, furnishing and installing of each RM-5 shall be considered incidental to the adjacent guardrail system. Unless otherwise noted, the Contractor shall be resposible for mounting RM-5s on all existing metal guardrails even when not shown on plans.

No new milled rumble strips or new signs were installed under this project

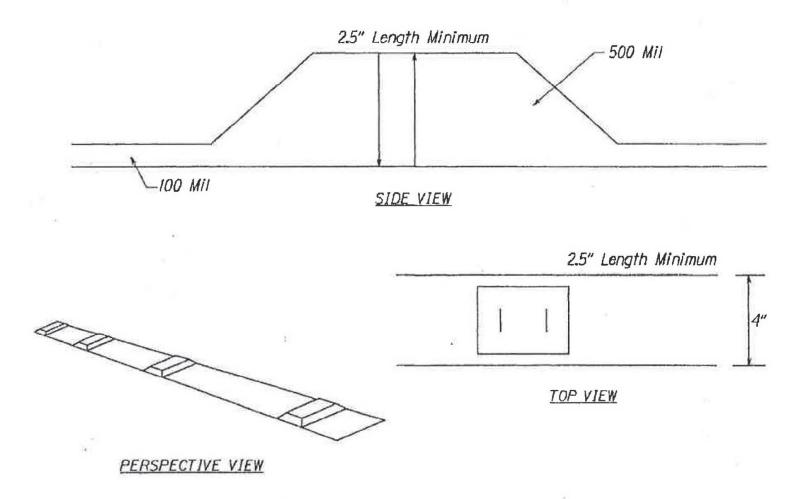
nt Marking and New	
ocations	
-2	
200(155)	

STATE OF HAWAII DEPARTMENT OF TRANSPORTATION HIGHWAYS DIVISION
PAVEMENT MARKING
LEGEND, DETAILS & NOTES
INTERSTALE ROUTE H-2 and MOANALUA EREEWAY
Guardrail and Shoulder Improvements
Federal-Aid Project No. NH-STP-0300(164)
Seate: As Noted Date: Aug., 2020
SHEET No. 71 OF 59 SHEETS
59

4"21/2"	2'-91/2"	21/2"	2'-91/2"	21/2"	2'-91/2"	21/2" 43/4"
> <-> <		> < > < -				

Profiles placed on 36" o.c. 500 mil height, including 100 mil baseline. Width equal to approximately baseline width.

1

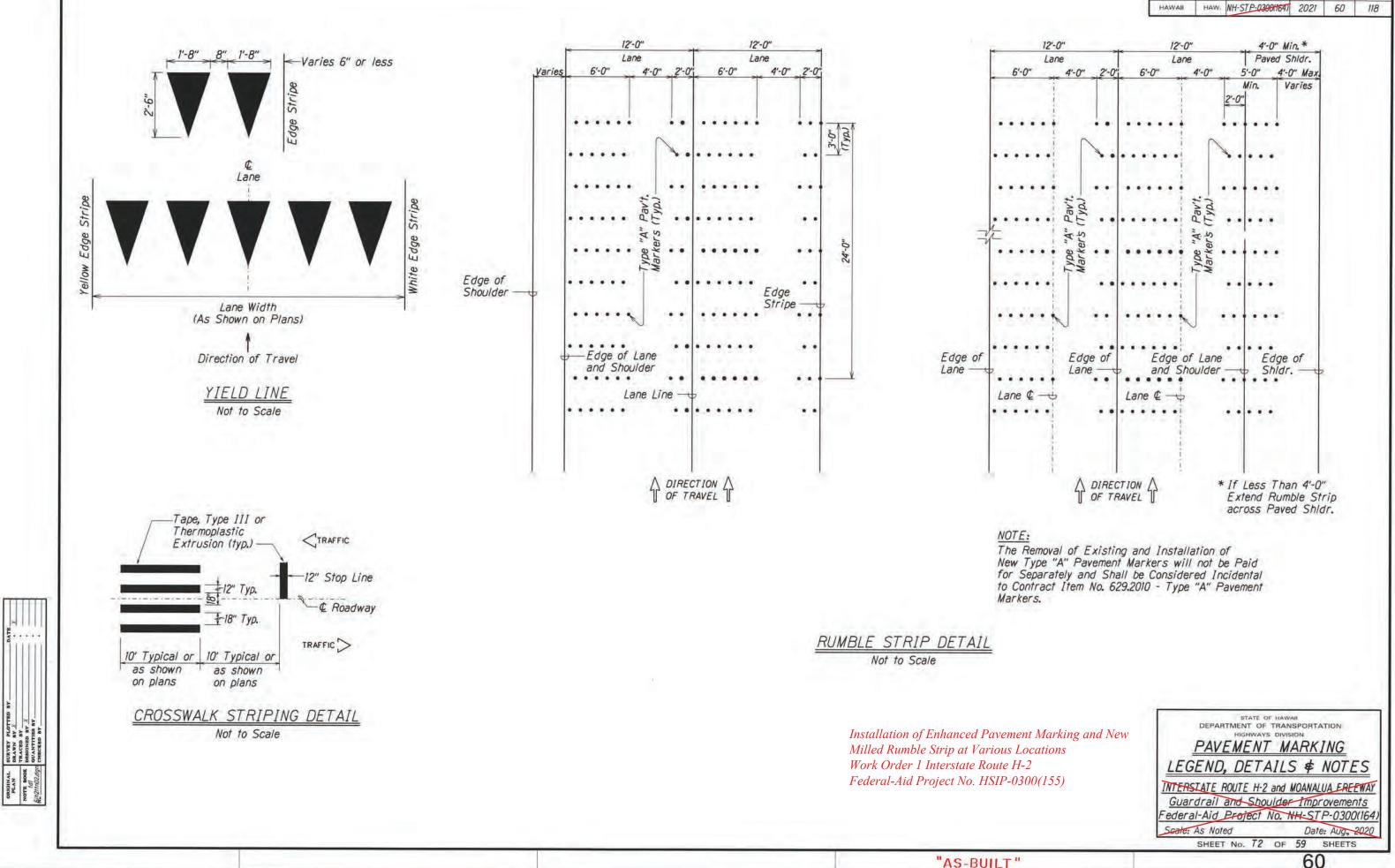


# PROFILED THERMOPLASTIC STRIPING Not to Scale

HSIP-0300(155) 629-13a

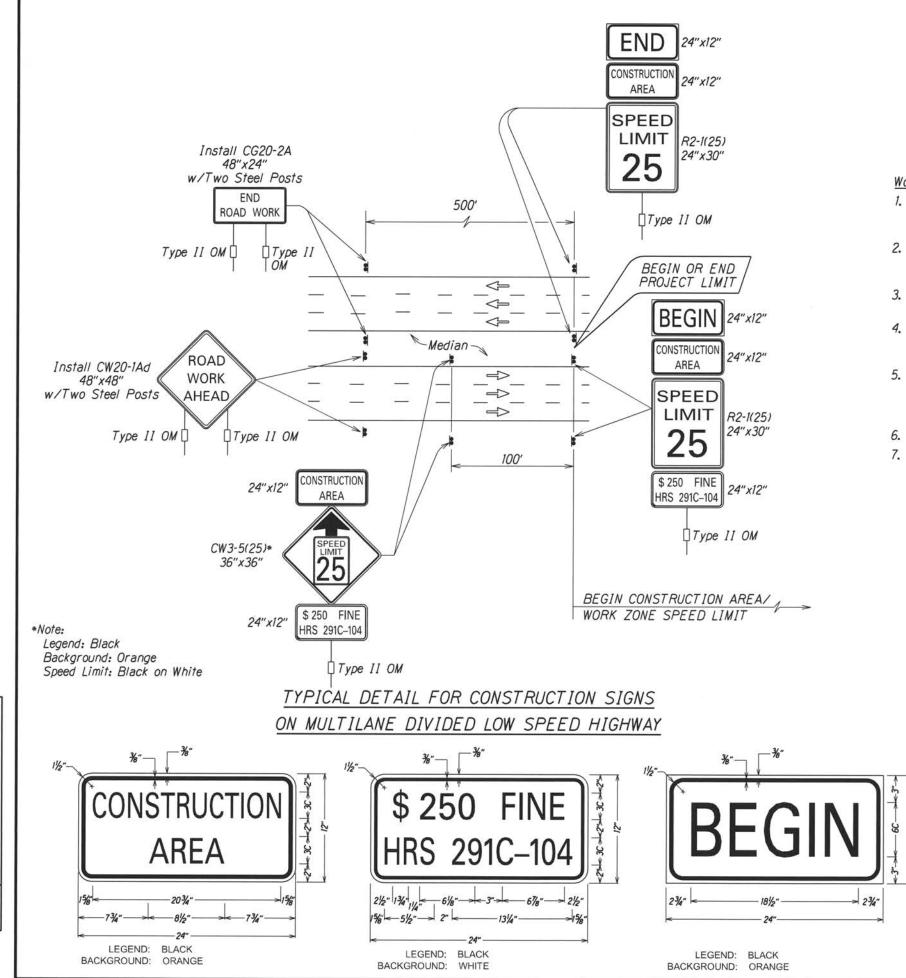
# ADDENDUM NO. 3 r9/26/18

td2/may/karl/Striping/profiled thermoplastic



X

FED. ROAD DIST. NO.	STATE	FED. AID PROJ. NO.	FISCAL	SHEET NO.	TOTAL
HAWAII	HAW.	NH-STP-0300(164)	2021	60	118



atv . . . .

SURVEY PLOT DRAWN BY TRACED BY DESIGNED BY QUANTITIES B

ORIGINAL PLAN NOTE BOOK Idi filitin03.dgn

#### Work Zone Note:

- each work zone as shown on this plan.

- be considered incidental to Item No. 645.0100 Traffic Control.

"AS-BUILT"

LEGEND: BLACK

BACKGROUND: ORANGE

4%

- %"

FED. ROAD DIST. NO.	STATE	FED. AID PROJ. NO.	FISCAL YEAR	SHEET NO.	TOTAL SHEETS
HAWAII	HAW.	NH-STP-0300(164)	2021	61	118

1. This Work Zone Sign Plan is intended for use on long-term stationary work zones/construction phases (3 days or more). All work zones or construction phases less than 3 days duration will use Traffic Control Plans shown in Section 645 of the Special Provisions.

2. All existing regulatory speed limit signs with posts within the work zone/project limits shall be removed and replaced with work zone speed limit sign assemblies (R2-1(25) and CW3-5(25) with "CONSTRUCTION AREA" and "\$250 FINE HRS 291C-104" Supplemental Sign(s).

3. Construction sign assemblies shall be installed on both the approaching and trailing ends of


4. Each construction warning sign shall have a minimum of two (2) Type II OM. Each work zone speed limit assembly shall have a minimum of one (1) Type II OM. Installation of each Type II OM shall be considered incidental to Item No. 645.0100 - Traffic Control.

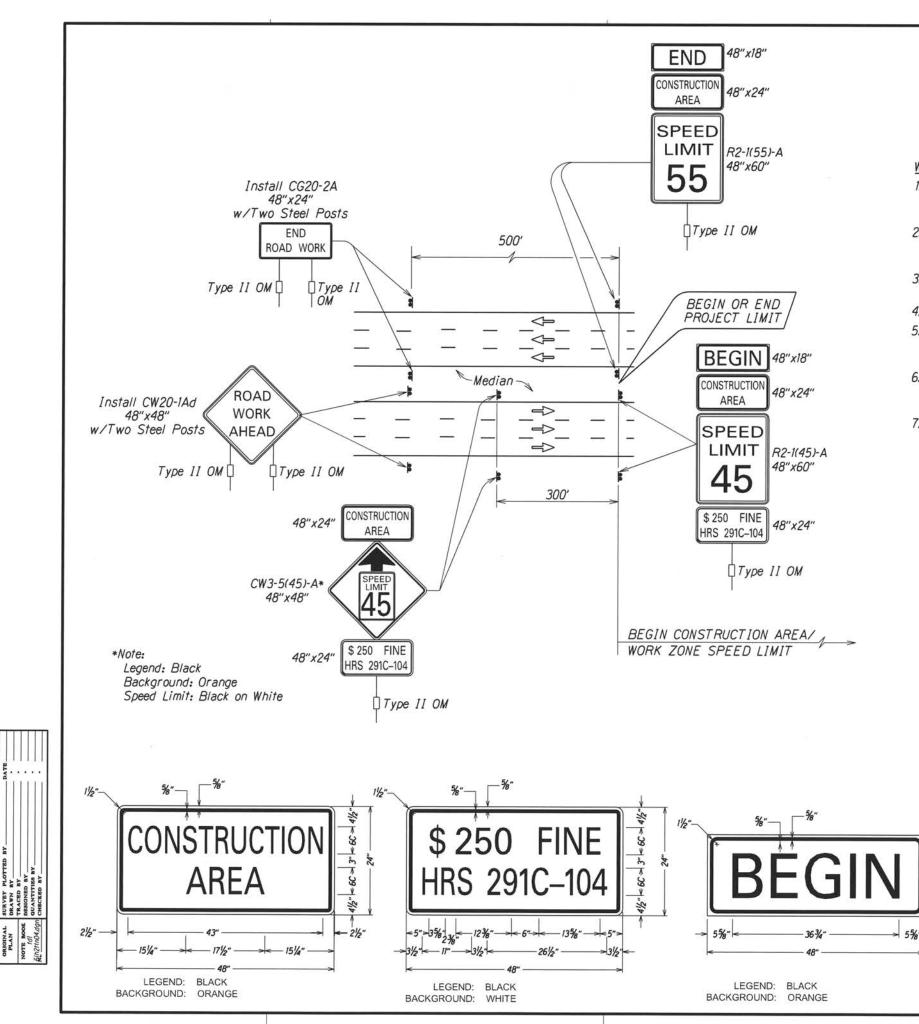
5. Upon the completion of all physical work or as directed by the Engineer, all construction signs and work zone speed limit assemblies shall be removed. All speed limit signs and posts that were existing at the start of the project within the work zone/project imits shall be restored back to their original locations and configurations.

6. Placement of construction signs shall not obstruct the path of pedestrians and bicyclists.

7. The removal and restoration of existing regulatory speed limit signs with new posts along with the installation, maintenance and removal of work zone speed limit sign assemblies shall

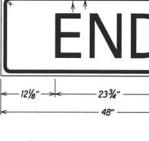
> Installation of Enhanced Pavement Marking and New Milled Rumble Strip at Various Locations *Work Order 1 Interstate Route H-2* Federal-Aid Project No. HSIP-0300(155)





#### Work Zone Notes:

- use Traffic Control Plans shown in Section 645 of the Special Provisions.
- speed limit signs within the work zone/project limits shall be restored.
- 645.0100 Traffic Control.
- 7. The daily covering and uncovering of existing regulatory speed limit signs along with the installation, maintenance, removal and daily covering and uncovering of work zone speed limit sign assemblies shall be considered incidental to Item No. 645.0100 - Traffic Control.



LEGEND: BLACK BACKGROUND: ORANGE

"AS-BUILT"

FED. ROAD DIST. NO.	STATE	FED. AID PROJ. NO.	FISCAL YEAR	SHEET NO.	TOTAL SHEETS
HAWAII	HAW.	NH-STP-0300(164)	2021	62	118

1. This Work Zone Sign Plan is intended for use on long-term stationary work zones/construction phases (3 days or more). All work zones or construction phases less than 3 days duration will

2. All existing regulatory speed limit signs within the work zone/project limits shall be covered and work zone speed limit sign assemblies (R2-1(45)-A and CW3-5(45)-A with "CONSTRUCTION AREA" and "\$250 FINE HRS 291C-104" Supplemental Sign(s) shall be displayed during lane closure hours.

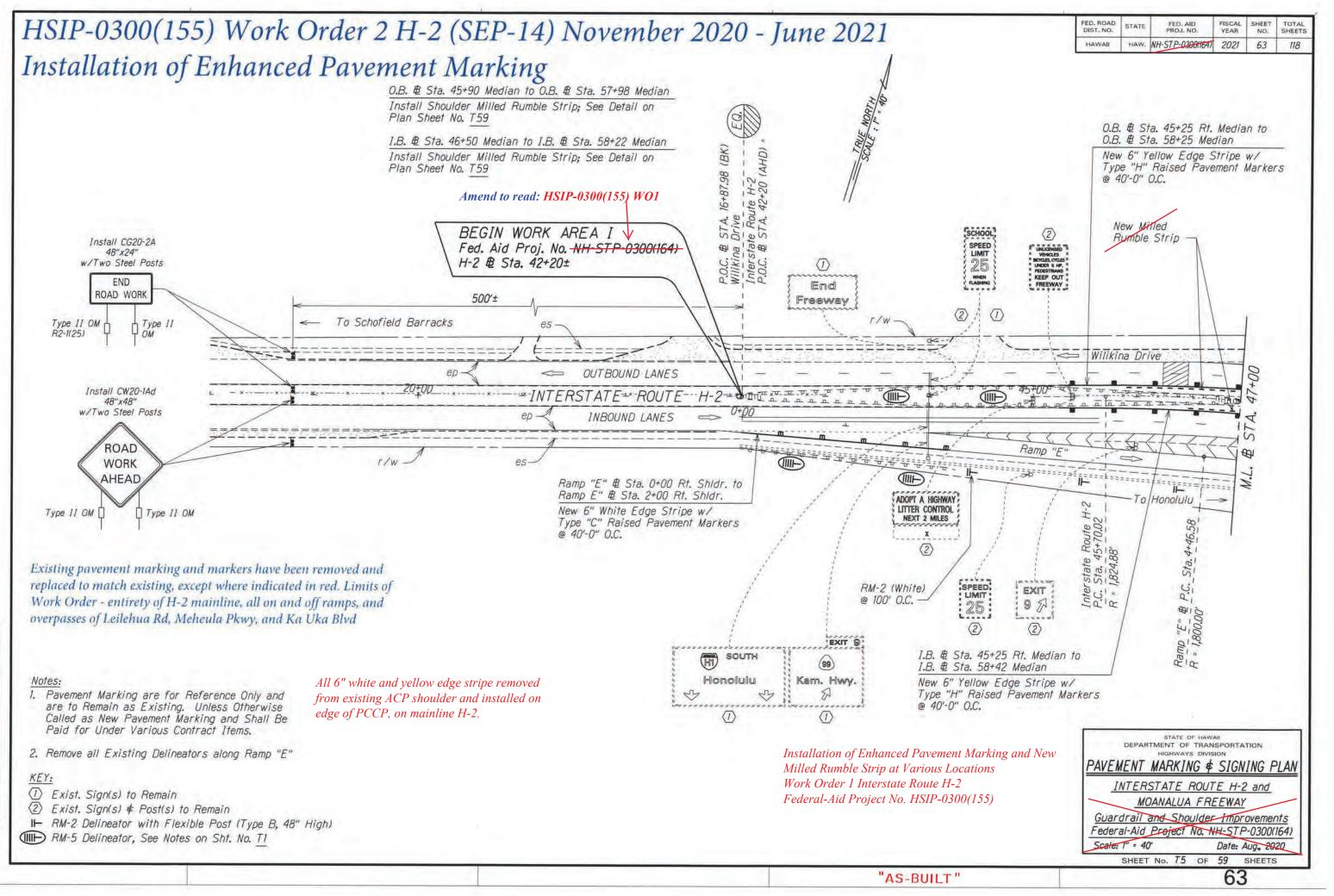
3. Upon the removal of the lane closure, all work zone speed limit signs shall be covered and existing

4. Construction signs shall be installed on both the approaching and trailing ends of each work zone. 5. Each construction sign and work zone speed limit assembly shall have a minimum of two (2) Type II OM. Installation of each Type II OM shall be considered incidental to Item No.

6. All work zone speed sign assembly shall be mounted on three (3) 4.00 lbs./ft. galvanized flanged channel sign posts with a sign clearance height of five (5) feet. Sign stiffeners as specified by Standard Plan Sheet TE-02 shall be installed as needed or as directed by the Engineer.

Installation of Enhanced Pavement Marking and New Milled Rumble Strip at Various Locations *Work Order 1 Interstate Route H-2* Federal-Aid Project No. HSIP-0300(155)

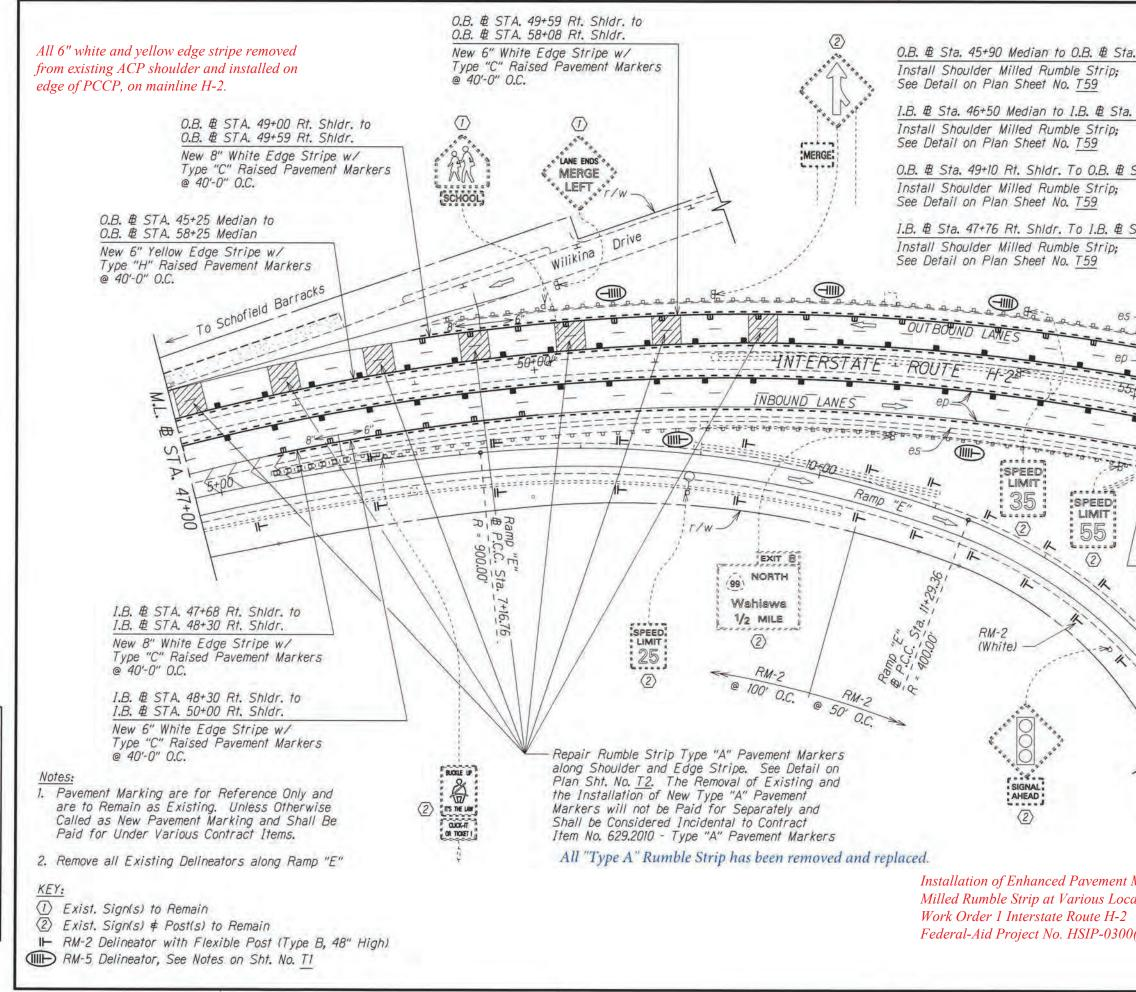
	10D	STATE OF HAWAII DEPARTMENT OF TRANSPORTATION HIGHWAYS DIVISION
		FREEWAY WORK ZONE SIGNING
— 12½	*-> 	PLAN, NOTES & DETAILS INTERSTATE ROUTE H-2 and MOANALUA FREEWAY Guardrail and Shoulder Improvements Federal-Aid Project No. NH-STP-0300(164) Seate: Not to Scale Date: Aug., 2020
		SHEET No. 74 OF 59 SHEETS



....

AN NA

DRAWN P DRAWN P TRACED DESIGNED QUANTIT

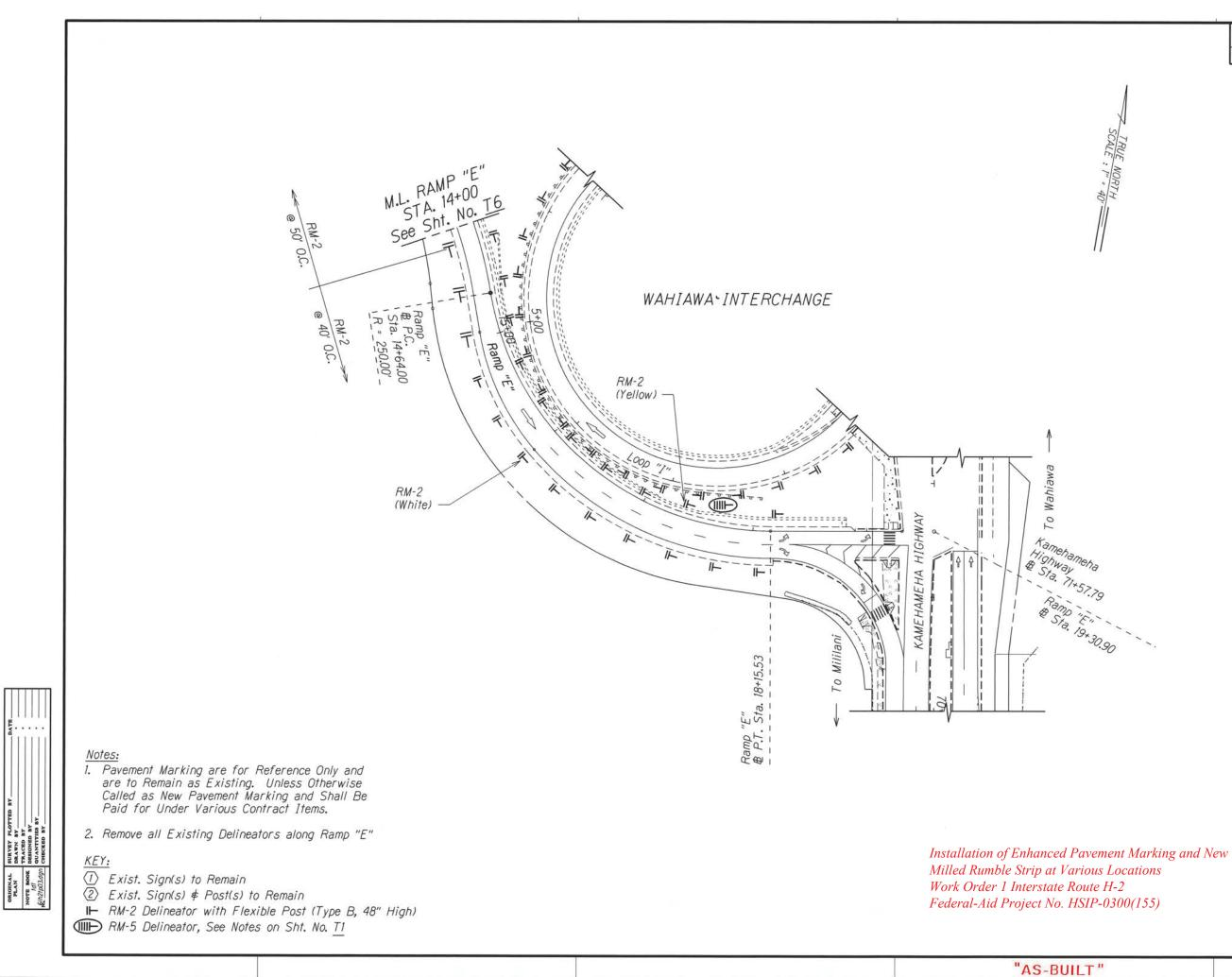


AN O BU

SURVEY I DRAWN B TRACED 1 DESIGNED OUANTITI CHECKED

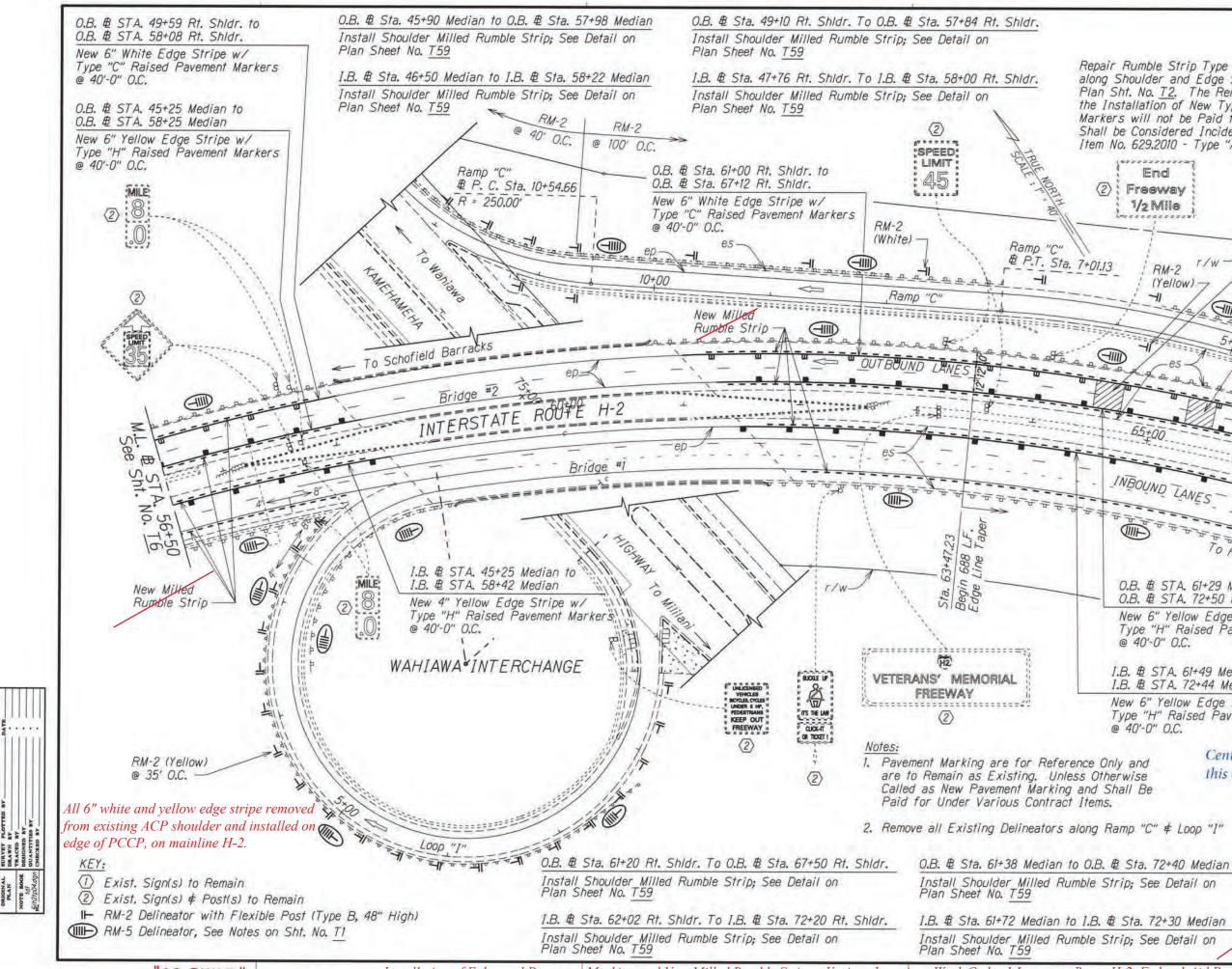
PLAN PLAN NOTE BOO Idl Gin2tp02.d

	FED. ROAD DIST. NO.	STATE	FED. AID PROJ. NO.	FISCAL	SHEET NO.	TOTAL
	HAWAII	HAW.	A COLORADOR DE NEURO	2021	64	118
57+98 Median						
58+22 Median.			I			
			J			
an ward an and			SCA	TD		
Sta. 57+84 Rt. Shld	r		LE :	TE I		
			1 =	NORTH		
ta. 58+00 Rt. Shidi	r.		40'-	I		
<u></u>	-					
	New Mill	ed.				
A	Rumble .					
~ //H			milled rum			
2 depall	installe	d on	H-2 under S	EP-14		
The fat	De a a		~			
	- B-		00			
		12	341			
		Y	No.			
	-	1S.	77.			
	+-1	100	0			
To Honolulu		Se.				
- Tonolulu		4				
I.B. ₺ STA. 45+25		to				
I.B. ₱ STA. 58+42						
New 6" Yellow Edg Type "H" Raised F	avement	Marke	ers			
@ 40'-0" O.C.						
*5						
1 Tri	- RM-2 (Yellow	1)				
1) fint	11011011	e				
I II LE						
L-NP 00	-1					
11- RA 14+00	1-					
M. Sight.						
# RAMP M.L. ST A. 14+00 See Sht. No.						
	-	212.0	STATE OF HAM			1
			HIGHWAYS DIVI	SION		
Marking and New	-		MARKING ∉			LAN
tions	1		STATE ROU			
(155)	Guar		OANALUA FR			ote
1001			Project No. 1			
		1" = 4	0'	Date: A	Aug., 20	20
		And the second second	TO	60	OUTETT	
	-	SHEET	No. 76 OF	<sup>59</sup>	SHEETS	5



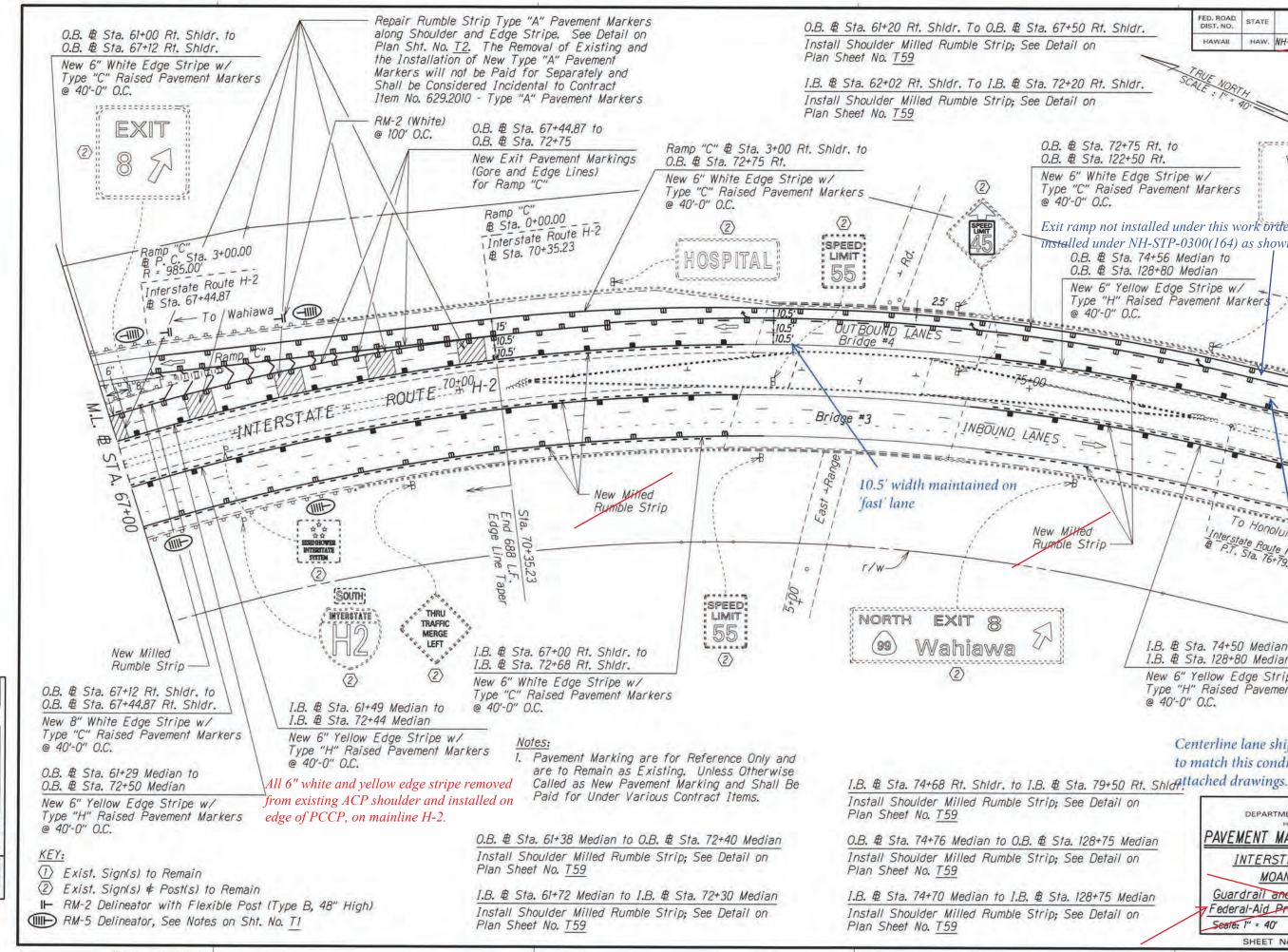
FED. ROAD DIST. NO.	STATE	FED. AID PROJ. NO.	FISCAL YEAR	SHEET NO.	TOTAL SHEETS
HAWAII	HAW.	NH-STP-0300(164)	2021	65	118

STATE OF HAWAII DEPARTMENT OF TRANSPORTATION HIGHWAYS DIVISION
PAVEMENT MARKING & SIGNING PLAN
INTERSTATE ROUTE H-2 and
MOANALUA FREEWAY
Guardrail and Shoulder Improvements Federal-Aid Project No. NH-STP-0300(164)
Seate: 1" = 40' Date: Aug., 2020
SHEET No. 77 OF 59 SHEETS
65



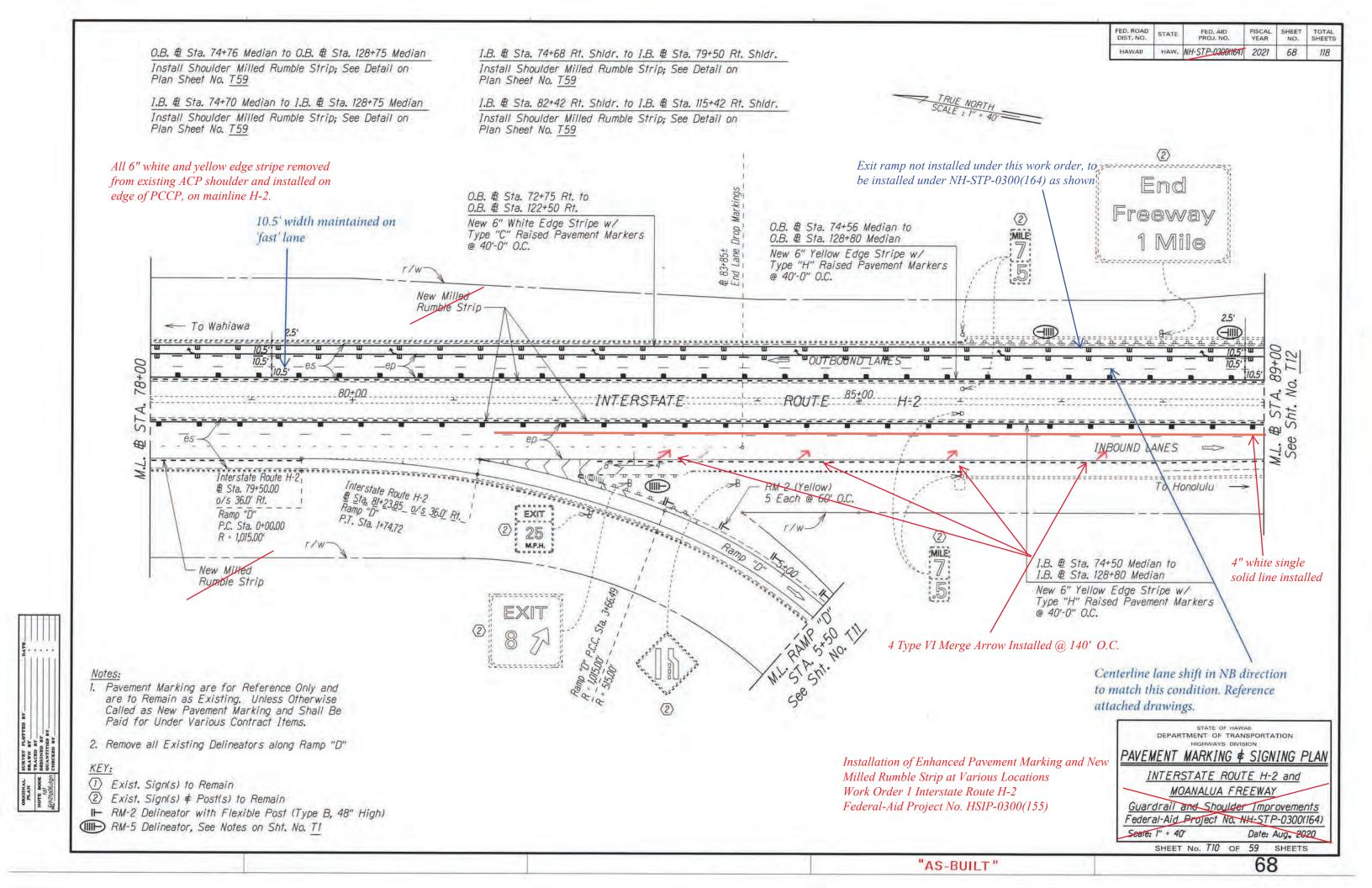
Installation of Enhanced Pavement Marking and New Milled Rumble Strip at Various Locations Work Order 1 Interstate Route H-2 Federal-Aid Project No. HSIP-0300(155,

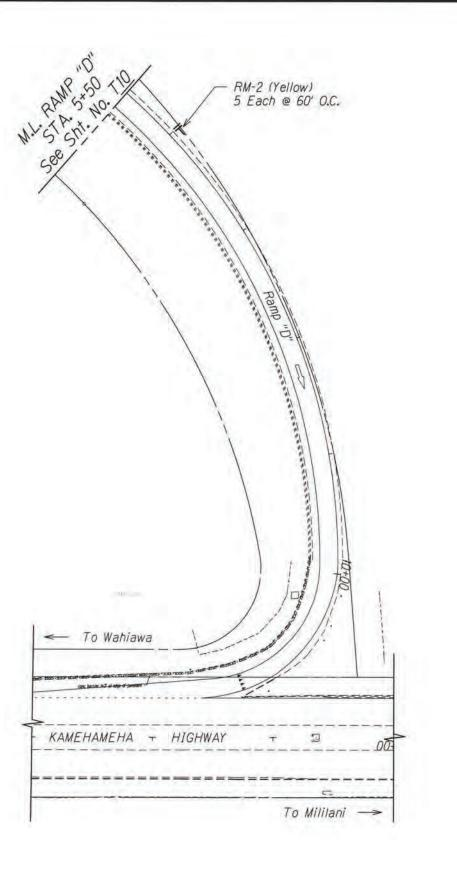
SHEET NO. FED. ROAD FISCAL TOTAL STATE FED. AID PROJ. NO. DIST. NO. HAW. NH-STP-0300(64) HAWAII 2021 66 118 Repair Rumble Strip Type "A" Pavement Markers along Shoulder and Edge Stripe. See Detail on Plan Sht. No. <u>T2</u>. The Removal of Existing and the Installation of New Type "A" Pavement Markers will not be Paid for Separately and Shall be Considered Incidental to Contract Item No. 629.2010 - Type "A" Pavement Markers End 2 Freeway EXIT 1/2 Mile 25 M.P.H. RM-2 (Yellow) -11 A AM \$2 To Honolulu 1.V 444 0.B. # STA. 61+29 Median to 0.B. ₱ STA. 72+50 Median New 6" Yellow Edge Stripe w/ Type "H" Raised Pavement Markers @ 40'-0" O.C. I.B. B STA. 61+49 Median to 1.B. B STA. 72+44 Median New 6" Yellow Edge Stripe w/ Type "H" Raised Pavement Markers @ 40'-0" O.C. Centerline lane shift in NB direction to match this condition. Reference attached drawings. STATE OF HAWAII DEPARTMENT OF TRANSPORTATION PAVEMENT MARKING & SIGNING PLAN INTERSTATE ROUTE H-2 and MOANALUA FREEWAY Guardrail and Shoulder Improvements ederal-Aid Project No. NH-STP-0300(164) Scale: 1" = 40' Date: Aug., 2020 SHEET No. T8 OF 59 SHEETS 66



Installation of Enhanced Pavement Marking and New Milled Rumble Strip at Various Locations Work Order 1 Interstate Route H-2 Federal-Aid Project No. HSIP-0300(155)

FED. ROAD TOTAL FISCAL SHEET STATE FED. AID PROJ. NO. DIST. NO. NO. HAW. NH-STP-0300(164) 2021 HAWAII 67 118 \*\*\*\*\*\*\*\*\*\*\*\*\* EXIT 8 0.B. # Sta. 72+75 Rt. to 0.B. B Sta. 122+50 Rt. Wahiawa New 6" White Edge Stripe w/ Type "C" Raised Pavement Markers @ 40'-0" O.C. Exit ramp not installed under this work order, to be installed under NH-STP-0300(164) as shown 0.B. & Sta. 74+56 Median to 0.B. B Sta. 128+80 Median New 6" Yellow Edge Stripe w/ Type "H" Raised Pavement Marker @ 40'-0" O.C. AU B P.T. Sta. 76+79.5 I.B. B Sta. 74+50 Median to I.B. B Sta. 128+80 Median New 6" Yellow Edge Stripe w/ Type "H" Raised Pavement Markers @ 40'-0" O.C. Centerline lane shift in NB direction to match this condition. Reference STATE OF HAWAII DEPARTMENT OF TRANSPORTATION PAVEMENT MARKING & SIGNING PLAN INTERSTATE ROUTE H-2 and MOANALUA FREEWAY Guardrail and Shoulder Improvements Federal-Aid Project No. NH-STP-0300(164) Seale: 1" = 40' Date: Aug., 2020 SHEET No. 79 OF 59 SHEETS 67





Installation of Enhanced Pavement Marking and New Milled Rumble Strip at Various Locations Work Order 1 Interstate Route H-2 Federal-Aid Project No. HSIP-0300(155)

"AS-BUILT"

### Notes:

F ....

SURVEY PLOT DRAWN BY TRACED BY DESIGNED BY QUANTITIES I CHECKED BY

PLAN PLAN NOTE BO 1. Pavement Marking are for Reference Only and are to Remain as Existing. Unless Otherwise Called as New Pavement Marking and Shall Be Paid for Under Various Contract Items.

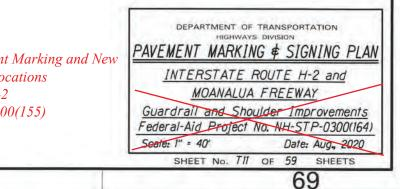
2. Remove all Existing Delineators along Ramp "D"

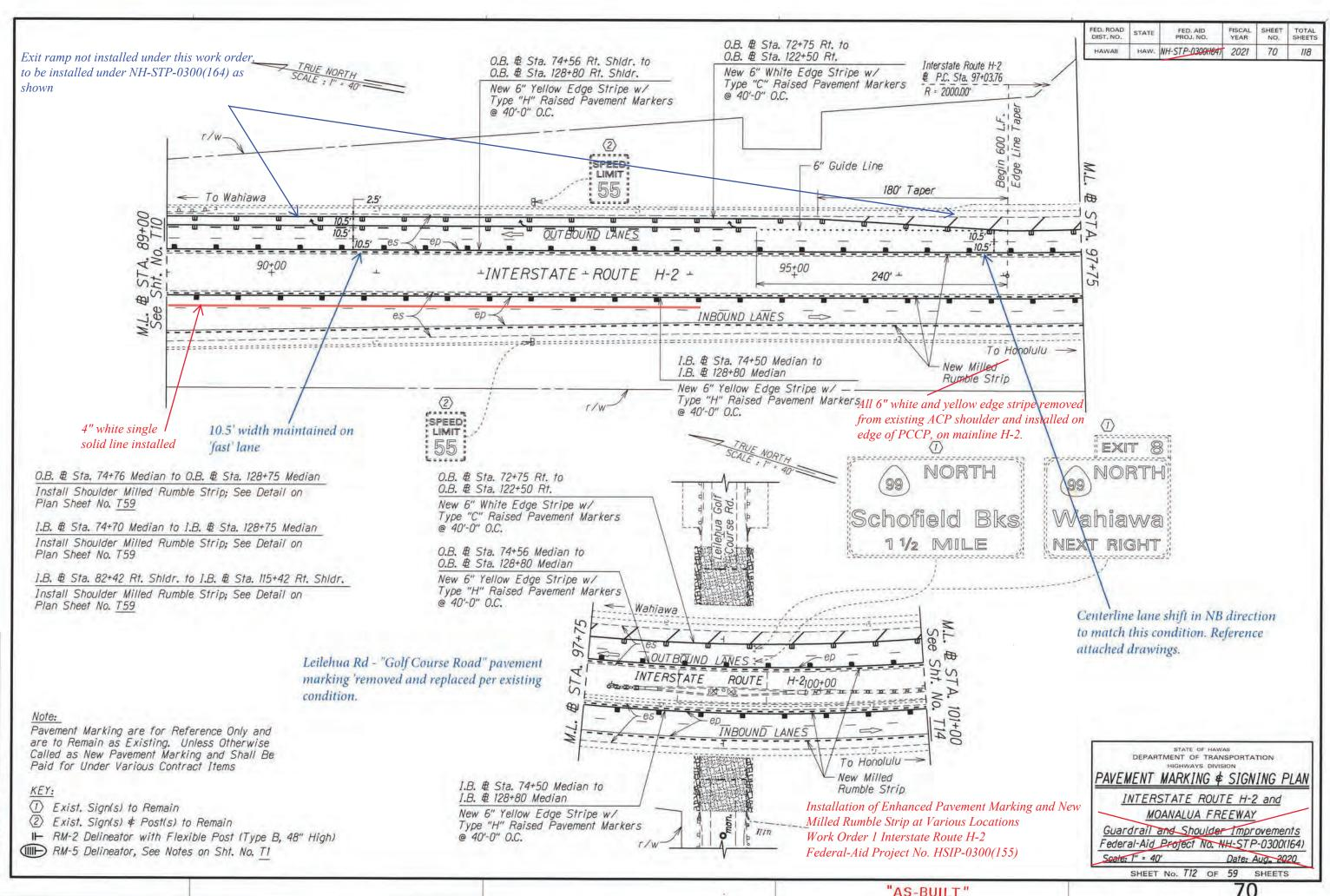
# KEY:


- (1) Exist. Sign(s) to Remain
- Exist. Sign(s) \$ Post(s) to Remain
- ► RM-2 Delineator with Flexible Post (Type B, 48" High)
- RM-5 Delineator, See Notes on Sht. No. T1

FED. ROAD DIST. NO.	STATE	FED, AID PROJ, NO.	FISCAL	SHEET NO.	TOTAL
HAWAII	HAW.	NH-STP-0300(64)	2021	69	118

SCALE : 1" = 40








	H-Z NORTH BO
	LANE SHIFT
For reference to Plan Sheets 67,68,70	(REV. 9/05/19

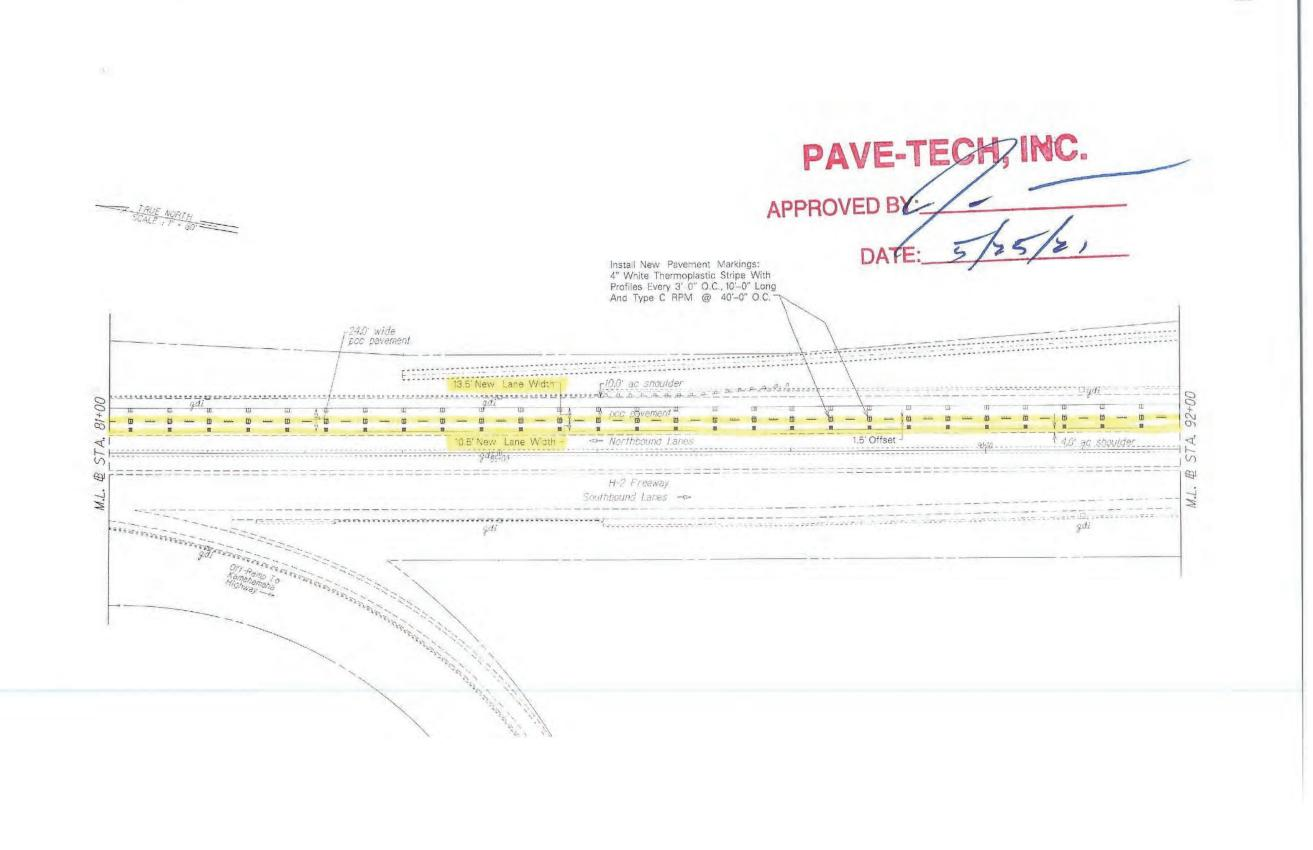
BOUND -93

1 0F 4.



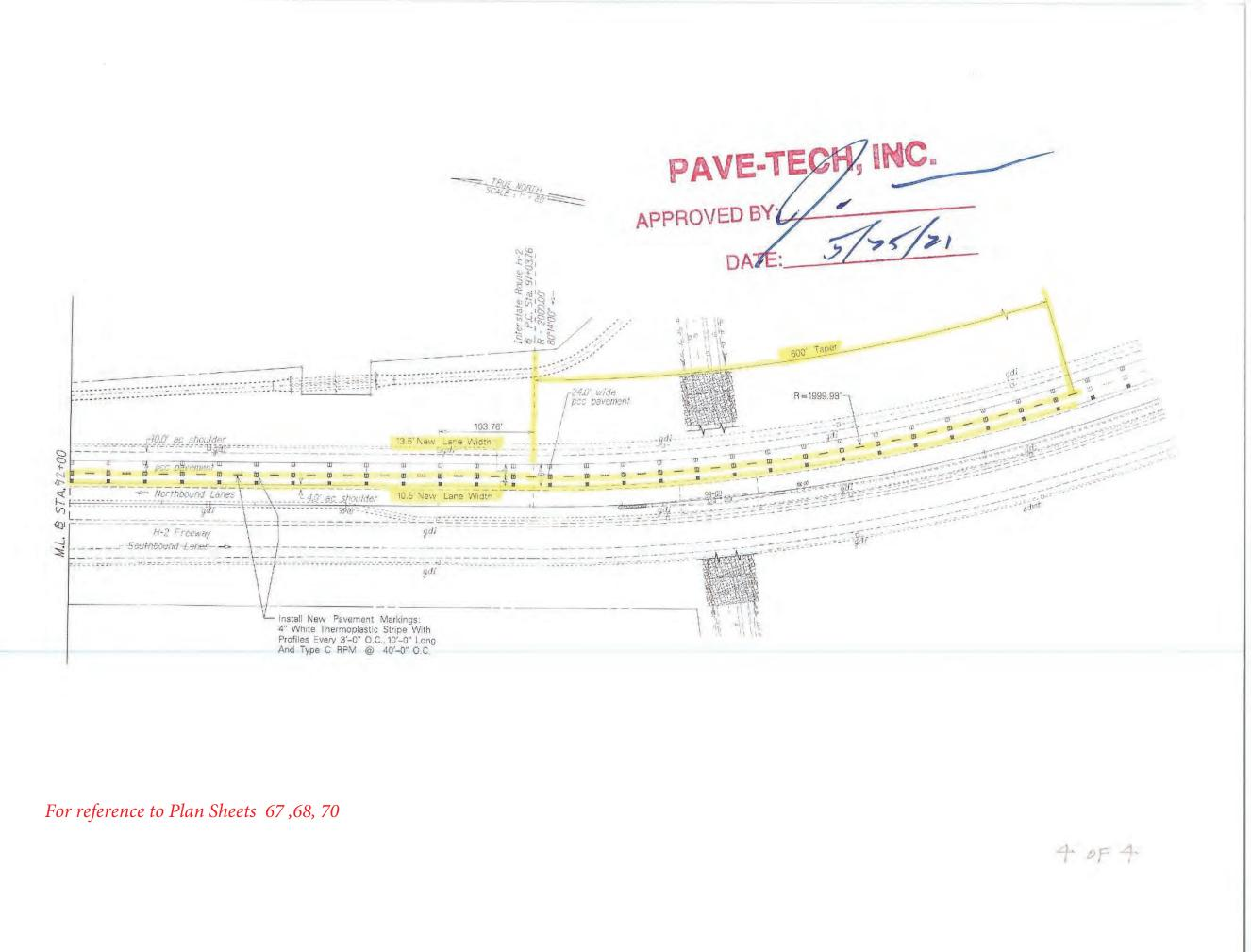
For reference to Plan Sheets 67,68, 70

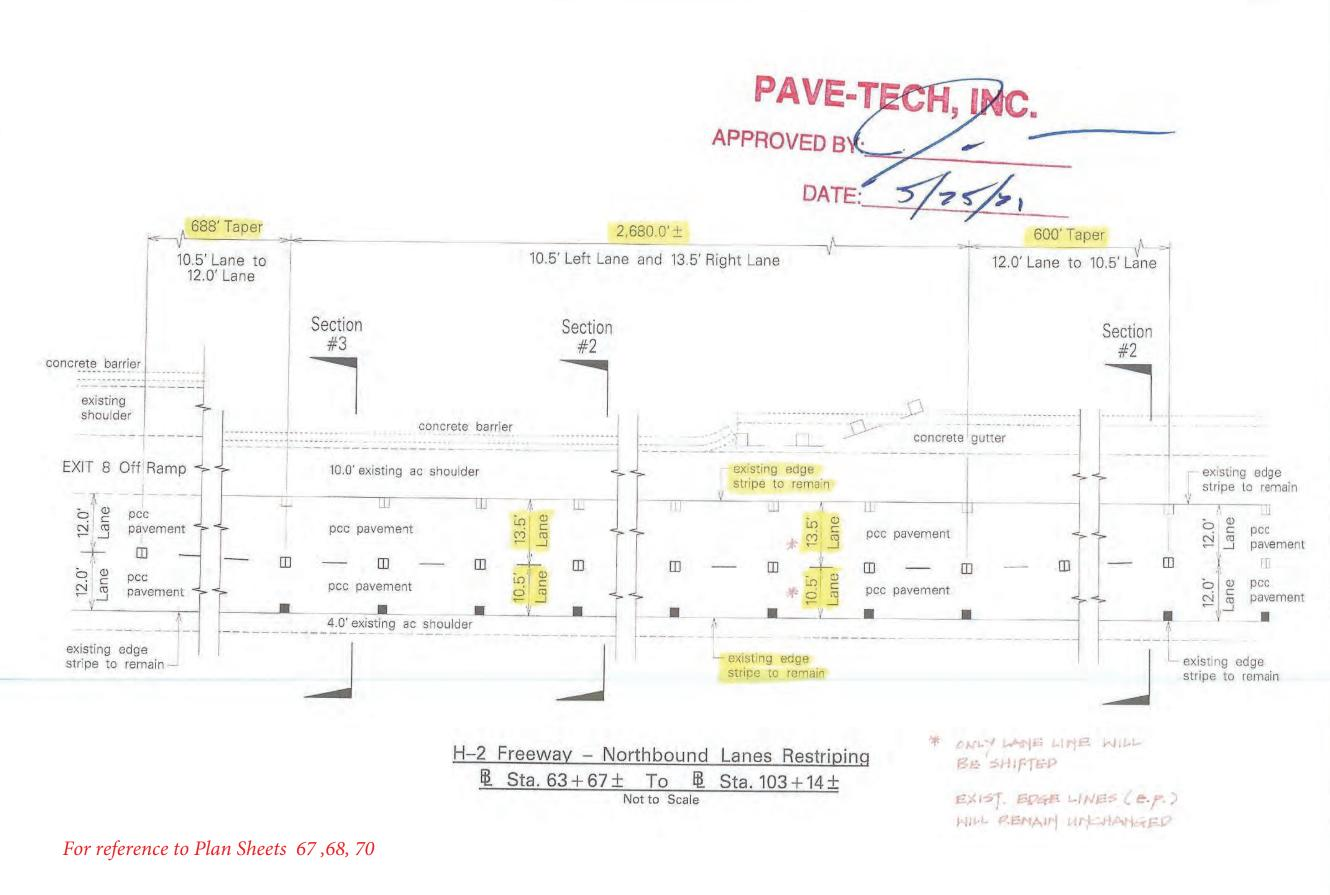
2 0F 7




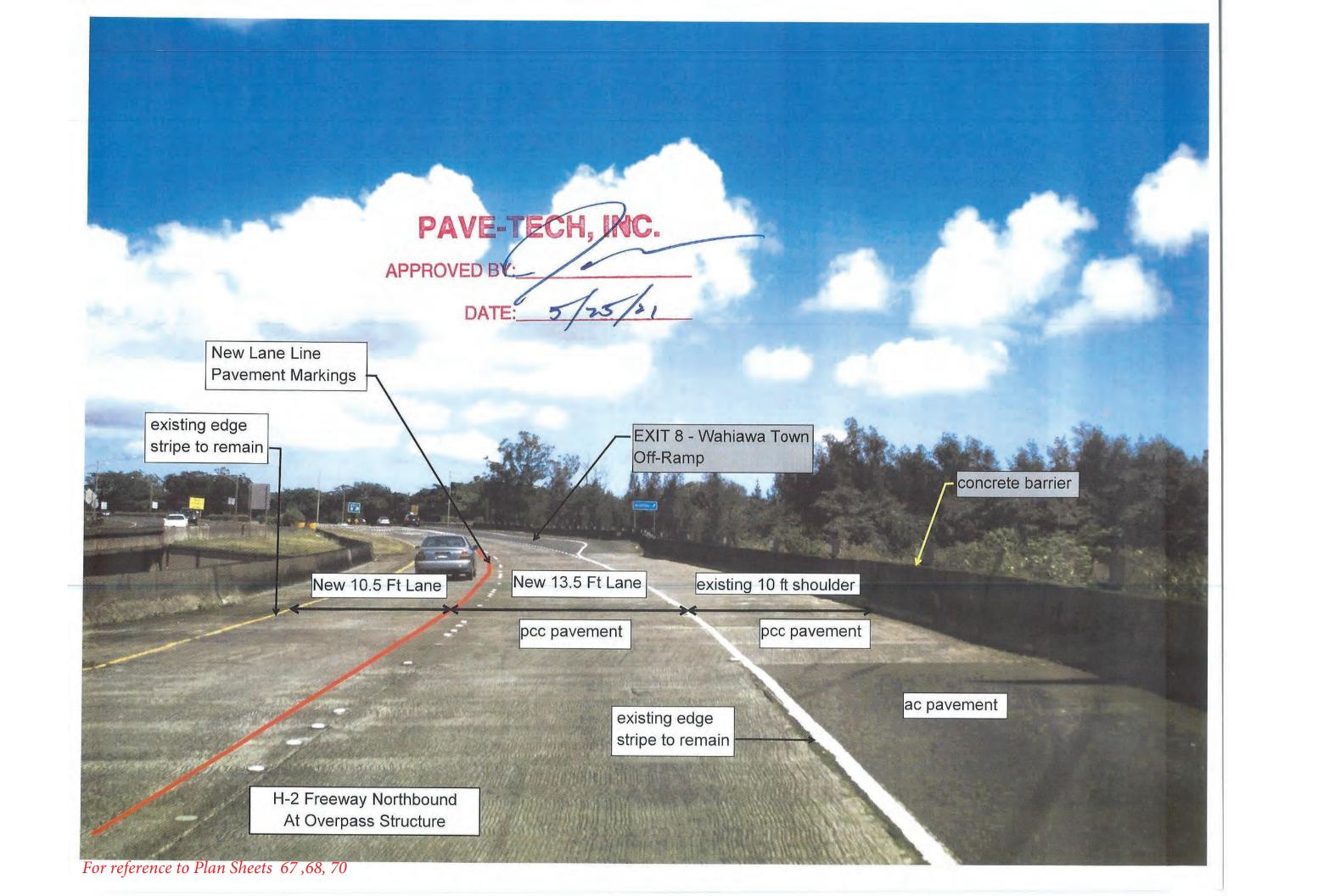
For reference to Plan Sheets 67,68, 70

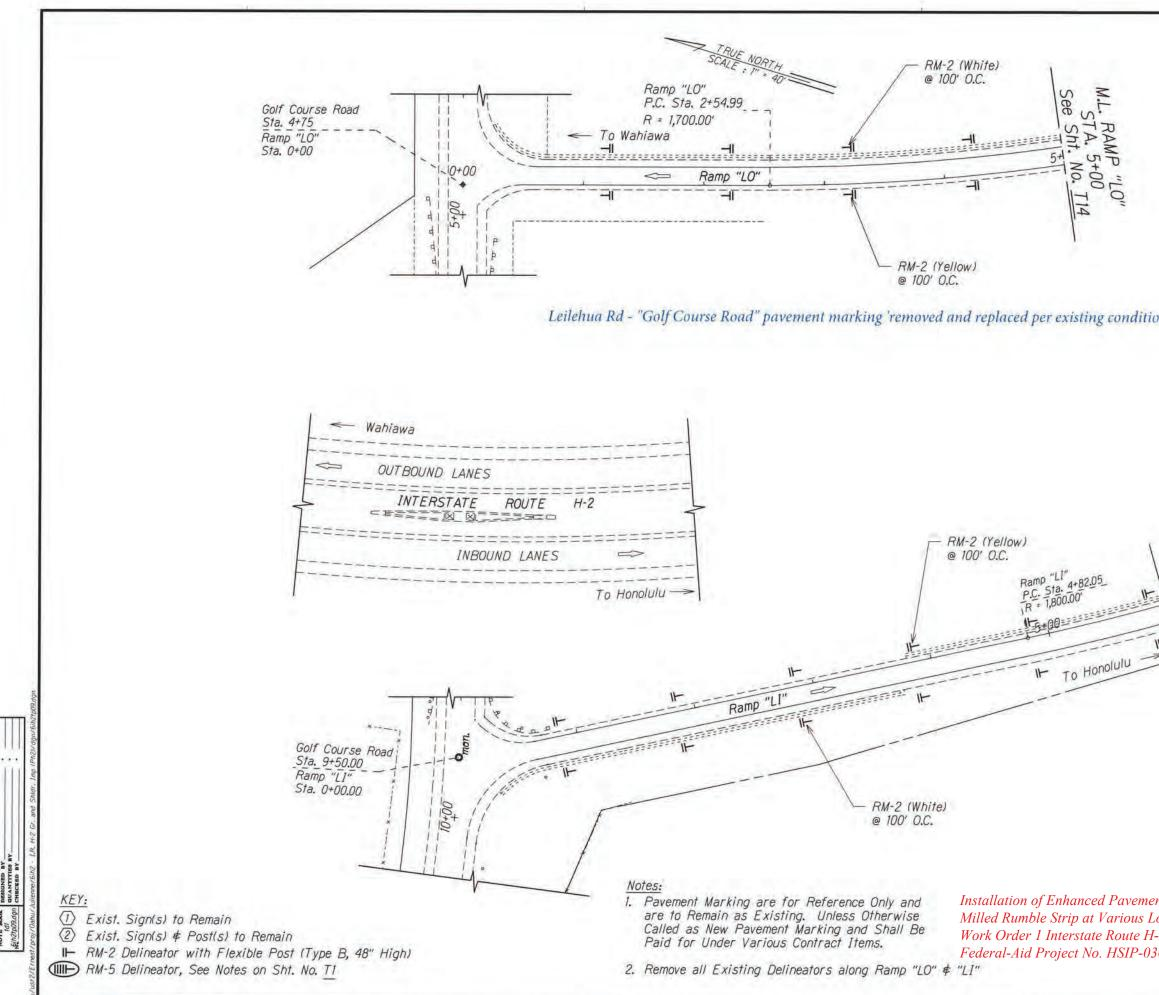
3 0F 4







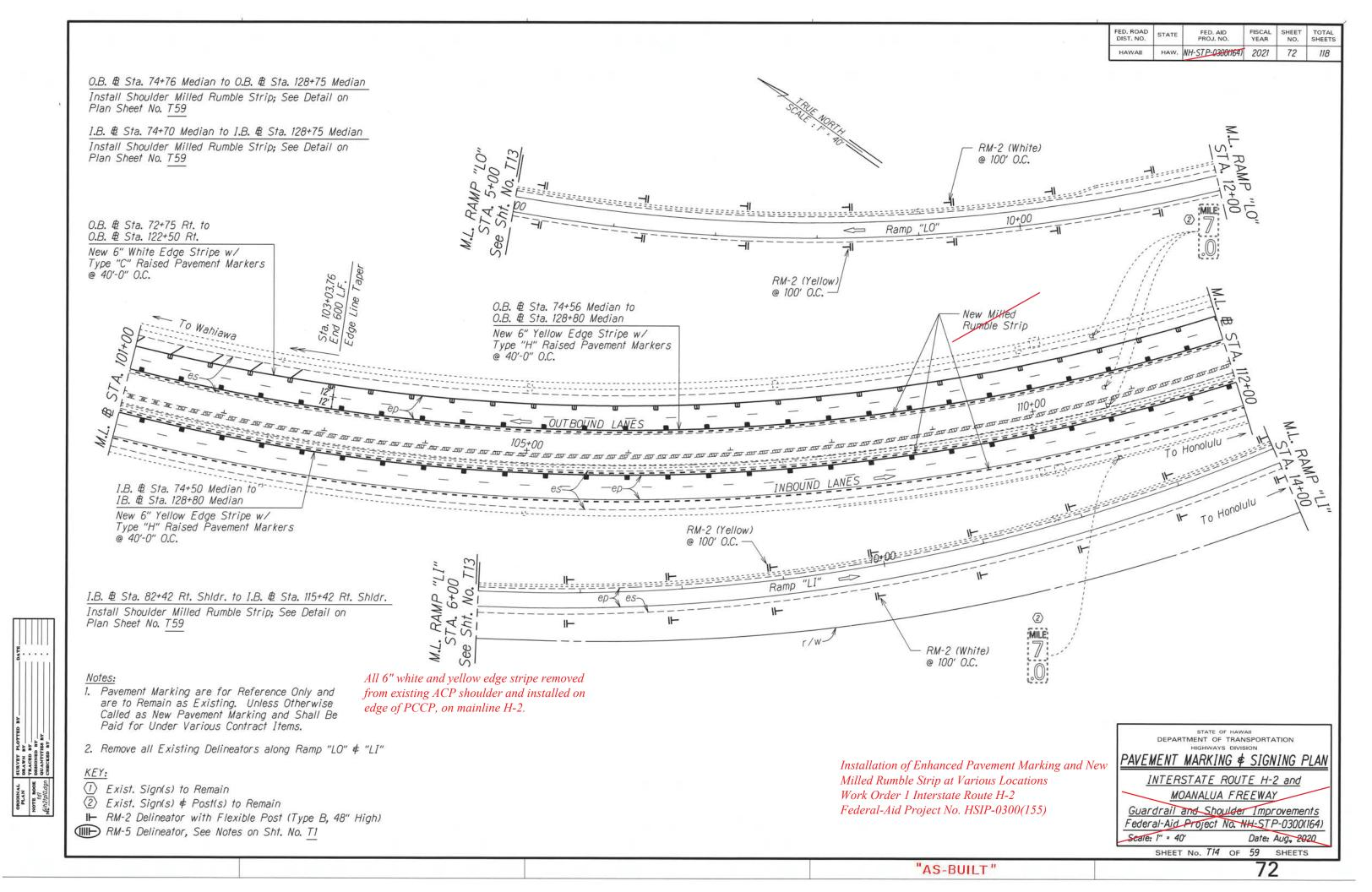


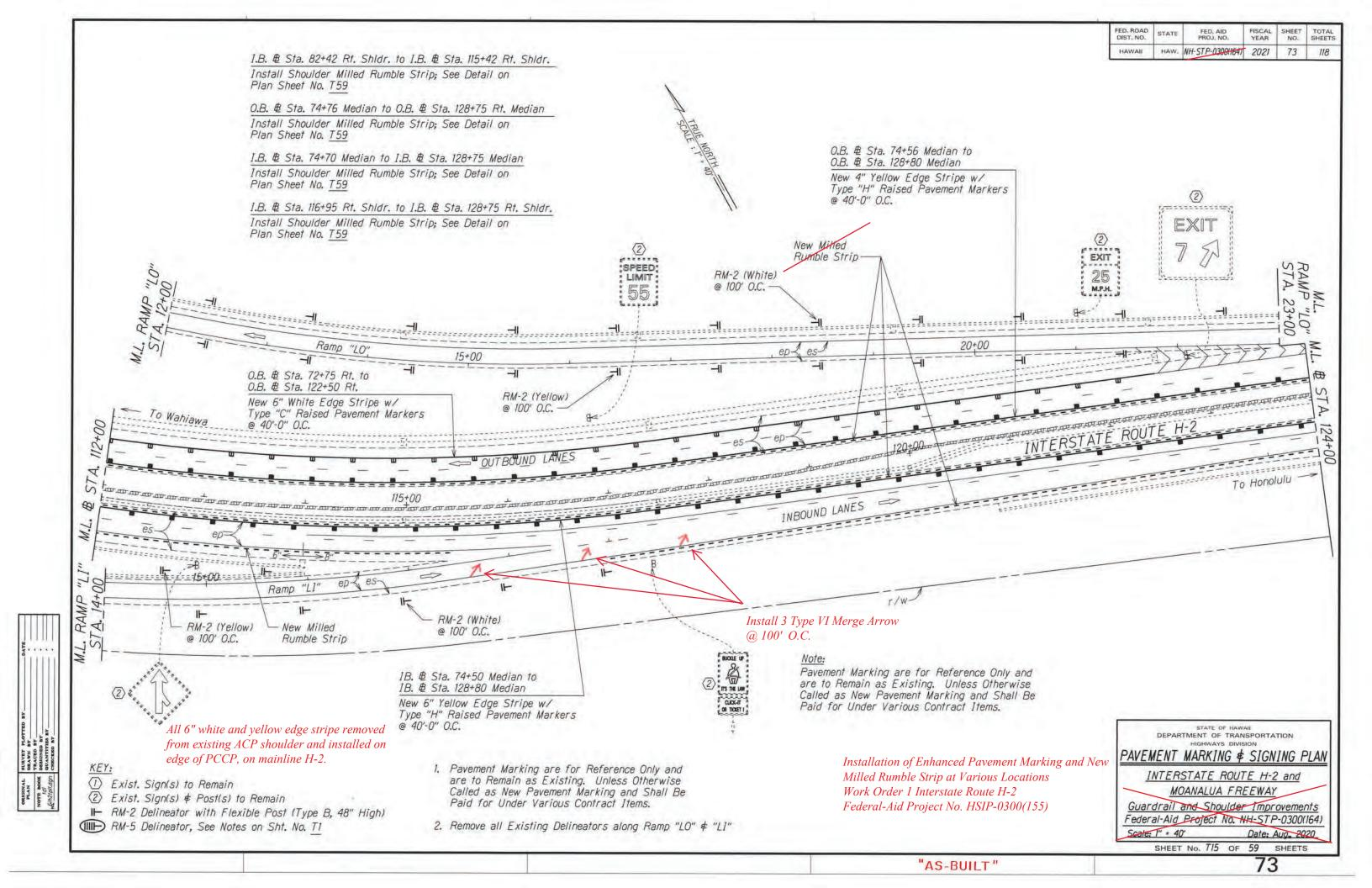


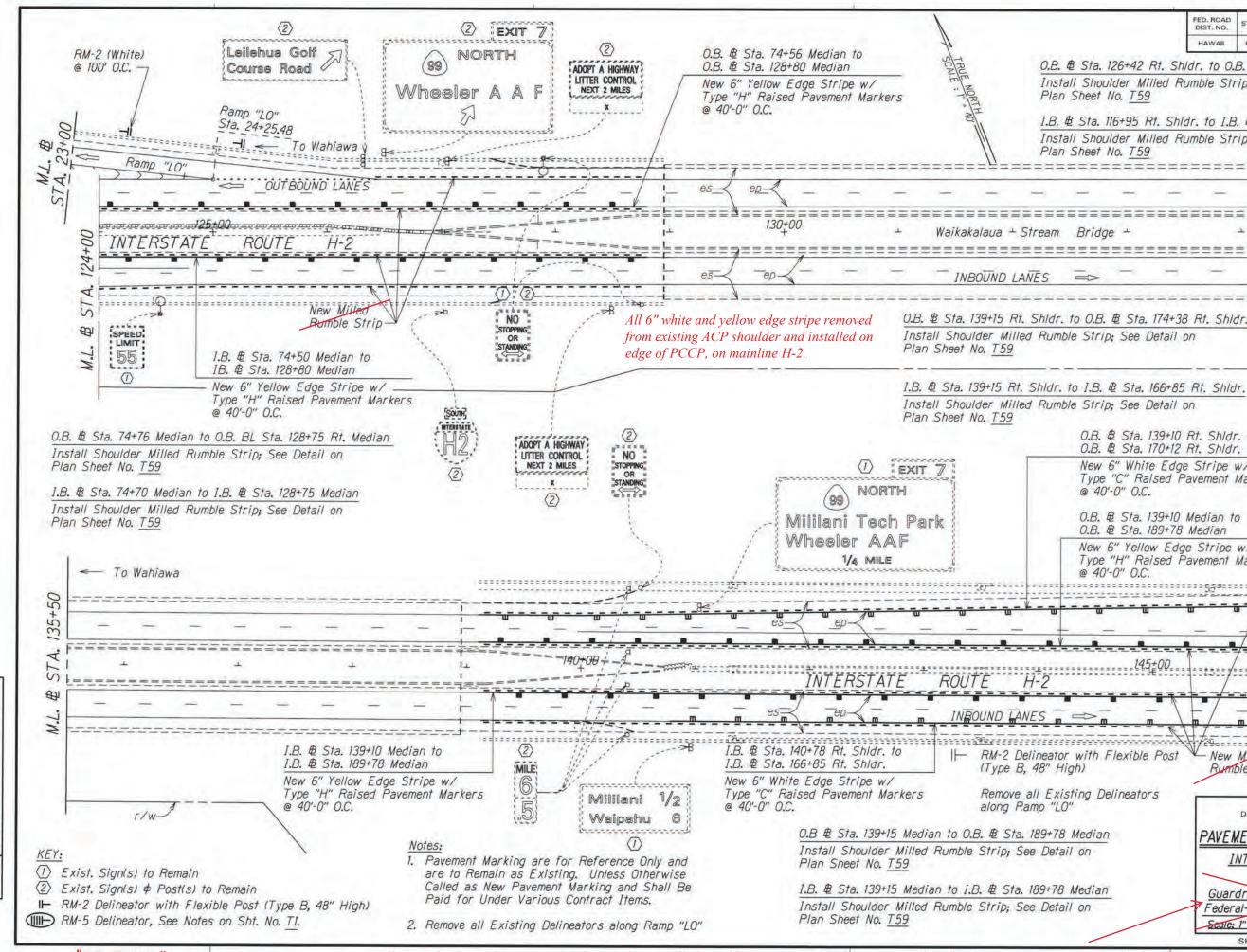
	FED, ROAD DIST, NO,	STATE	FED. AID PROJ. NO,	FISCAL	SHEET NO.	TOTAL
	HAWAII	HAW.	NH-STP-0300(164)	2021	71	118
1,						
7						
See See						
STARA						
TH OF NP						
LI OOLI						
14						
ľ						
	-					
		DEPAR	STATE OF HAWA	SPORTA	TION	
	PAVE	MENT	MARKING \$		ING H	PLAN
nt Marking and Ne <sup>-</sup> ocations	142	NTER	STATE ROUT	E H-2	2 and	
			OANALUA FRE			_
2						
2 00(155)	<u>Guar</u> Feder	al-Aid	and Shoulder Project No. N	H-STF	overne 2-0300	(164)

Date: Aug. 31, 2020

71

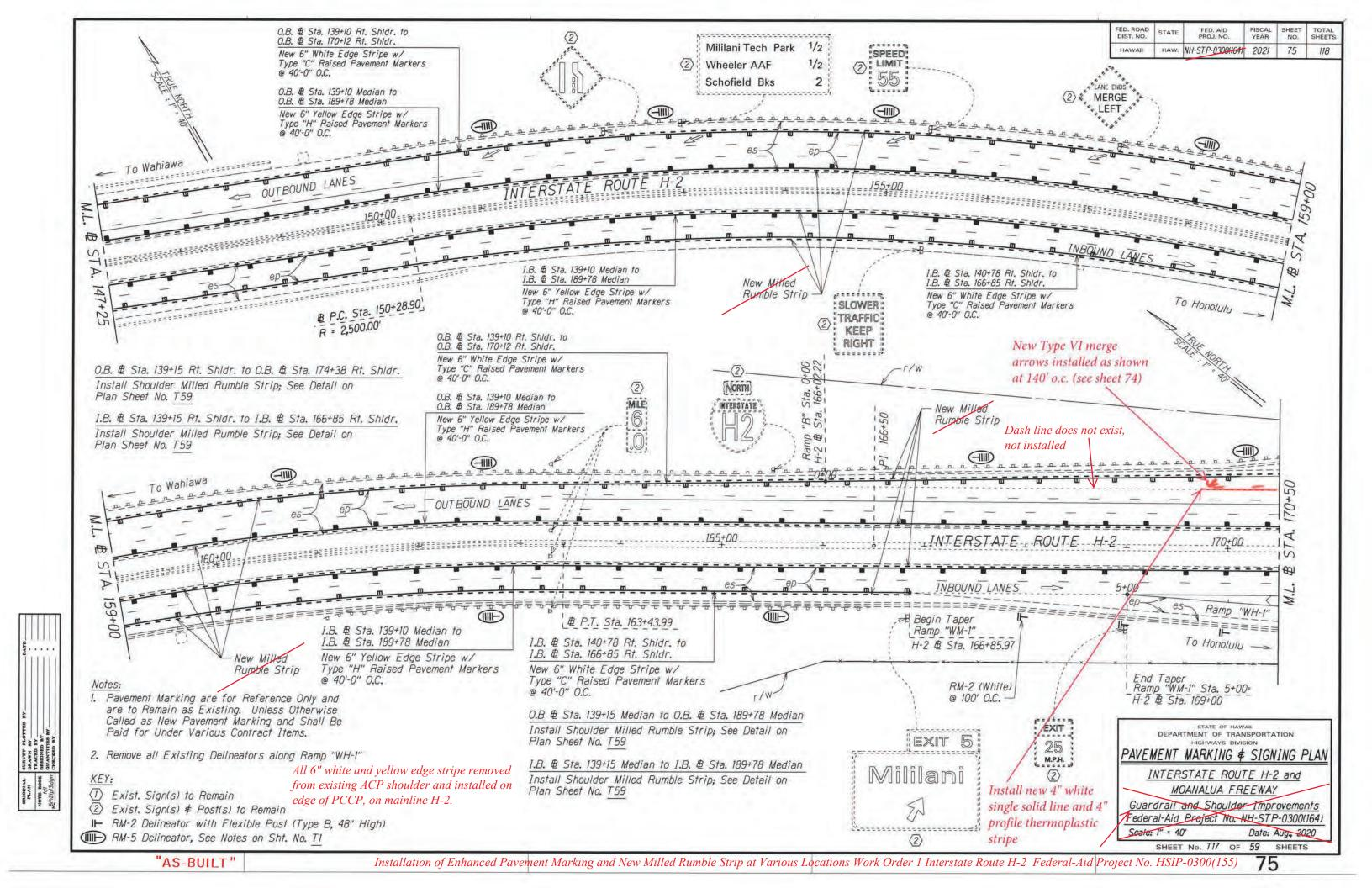


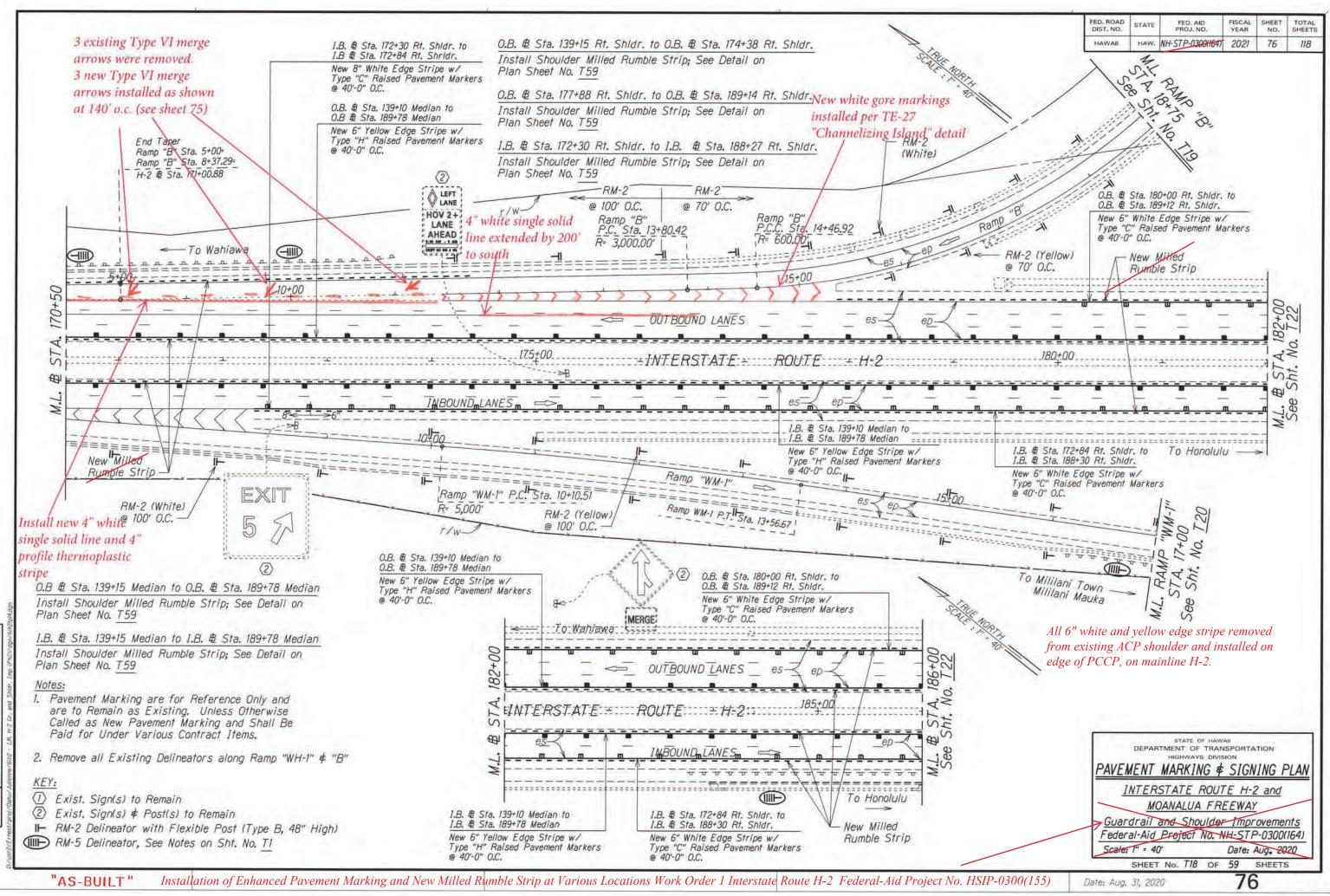




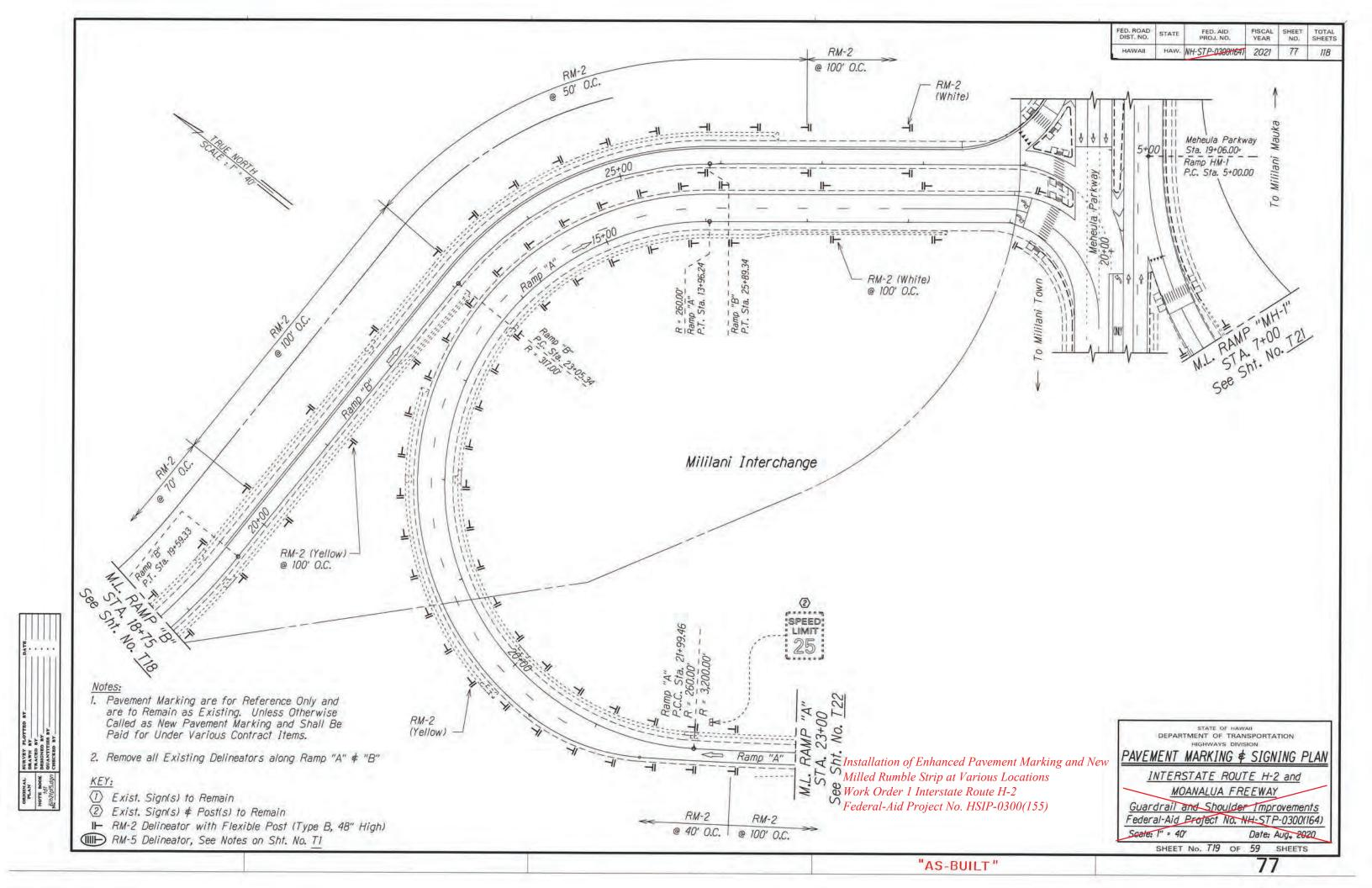
Installation of Enhanced Pavement Marking and New Milled Rumble Strip at Various Locations Work Order 1 Interstate Route H-2 Federal-Aid Project No. HSIP-0300(155,

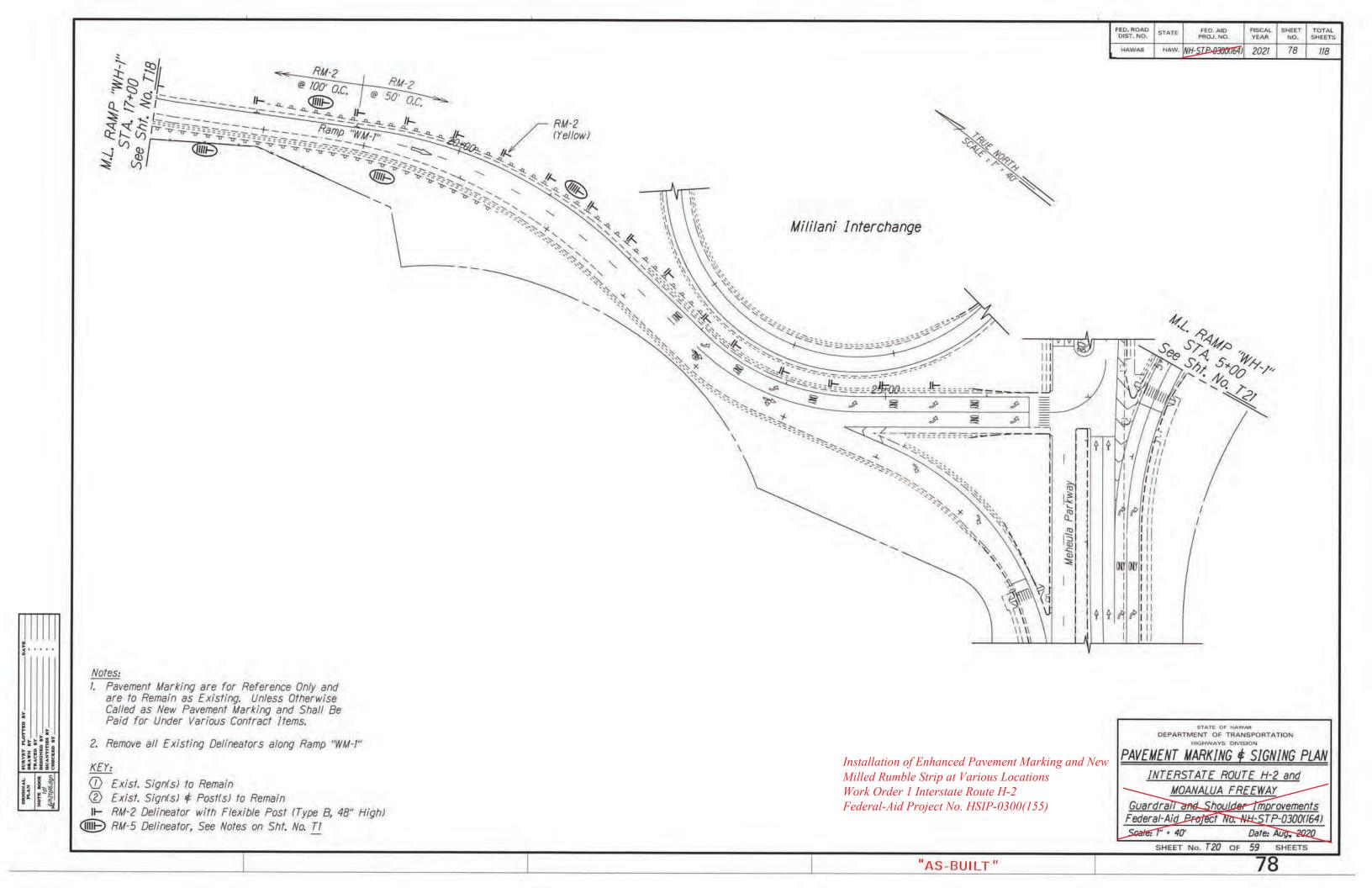
TOTAL FED. ROAD FISCAL SHEET STATE FED. AID PROJ. NO. DIST. NO. NO. HAWAII HAW. NH-STP-0300(64) 2021 74 118 0.B. ₺ Sta. 126+42 Rt. Shldr. to 0.B. ₺ Sta. 128+75 Rt. Shldr. Install Shoulder Milled Rumble Strip; See Detail on Plan Sheet No. T59 I.B. & Sta. 116+95 Rt. Shidr. to I.B. & Sta. 128+75 Rt. Shidr. Install Shoulder Milled Rumble Strip; See Detail on Plan Sheet No. T59 50 135. J 135+00 Bridge S Ð N.L. To Honolulu -> O.B. ₺ Sta. 139+15 Rt. Shldr. to O.B. ₺ Sta. 174+38 Rt. Shldr. r/w-0.B. # Sta. 139+10 Rt. Shldr. to 0.B. # Sta. 170+12 Rt. Shldr. New 6" White Edge Stripe w/ Type "C" Raised Pavement Markers @ 40'-0" O.C. 0.B. # Sta. 139+10 Median to 0.B. B Sta. 189+78 Median New 6" Yellow Edge Stripe w/ Type "H" Raised Pavement Markers @ 40'-0" O.C. Ni 4 145±00 felourererere and a second a second RM-2 Delineator with Flexible Post - New Milled To Honolulu Rumble Strip STATE OF HAWAII DEPARTMENT OF TRANSPORTATION PAVEMENT MARKING & SIGNING PLAN INTERSTATE ROUTE H-2 and MOANALUA FREEWAY Guardrail and Shoulder Improvements Federal-Aid Project No. NH-STP-0300(164. Scale: 1" = 40' Date: Aug. 2020 SHEET No. 716 OF 59 SHEETS 74

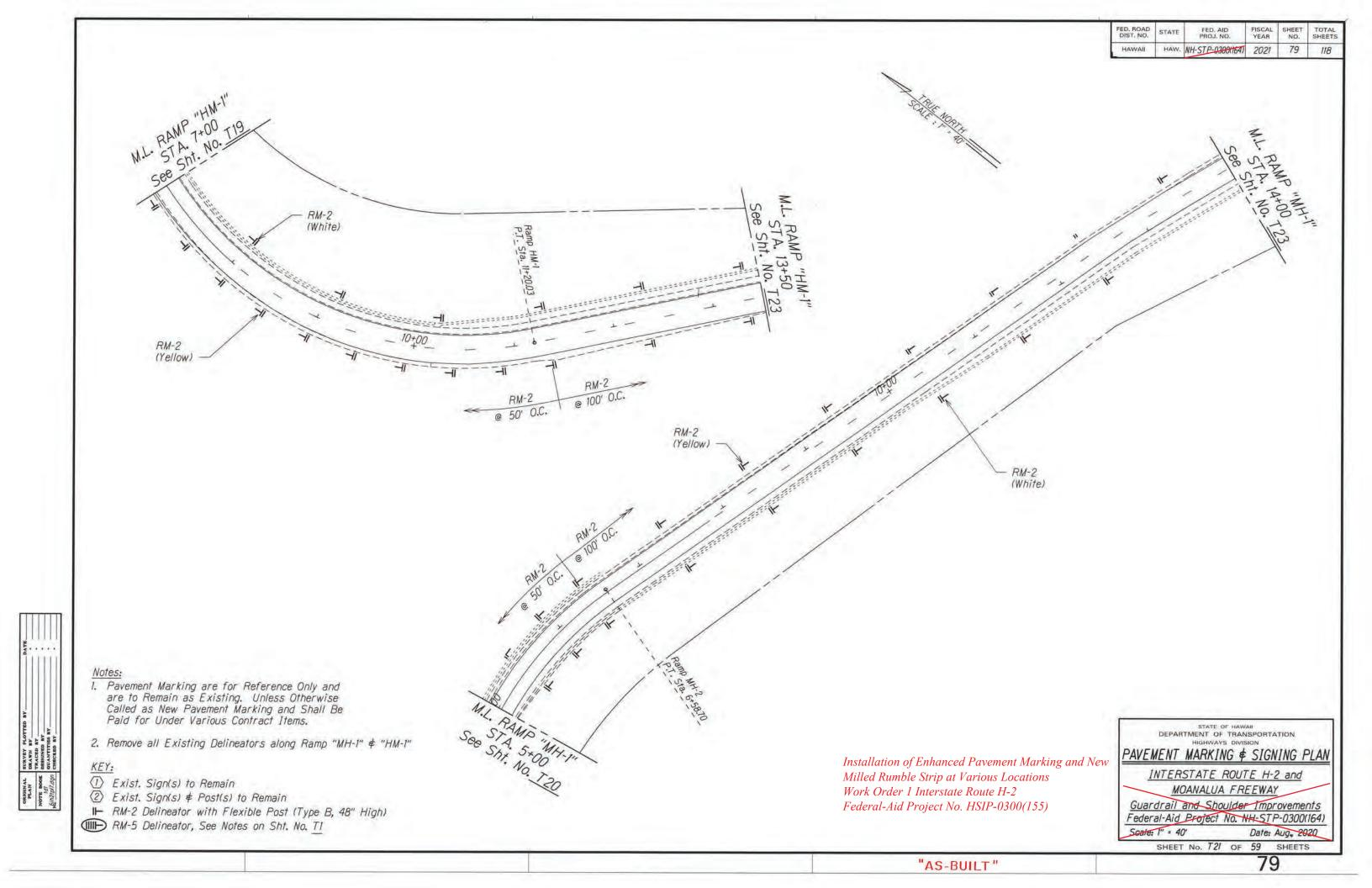


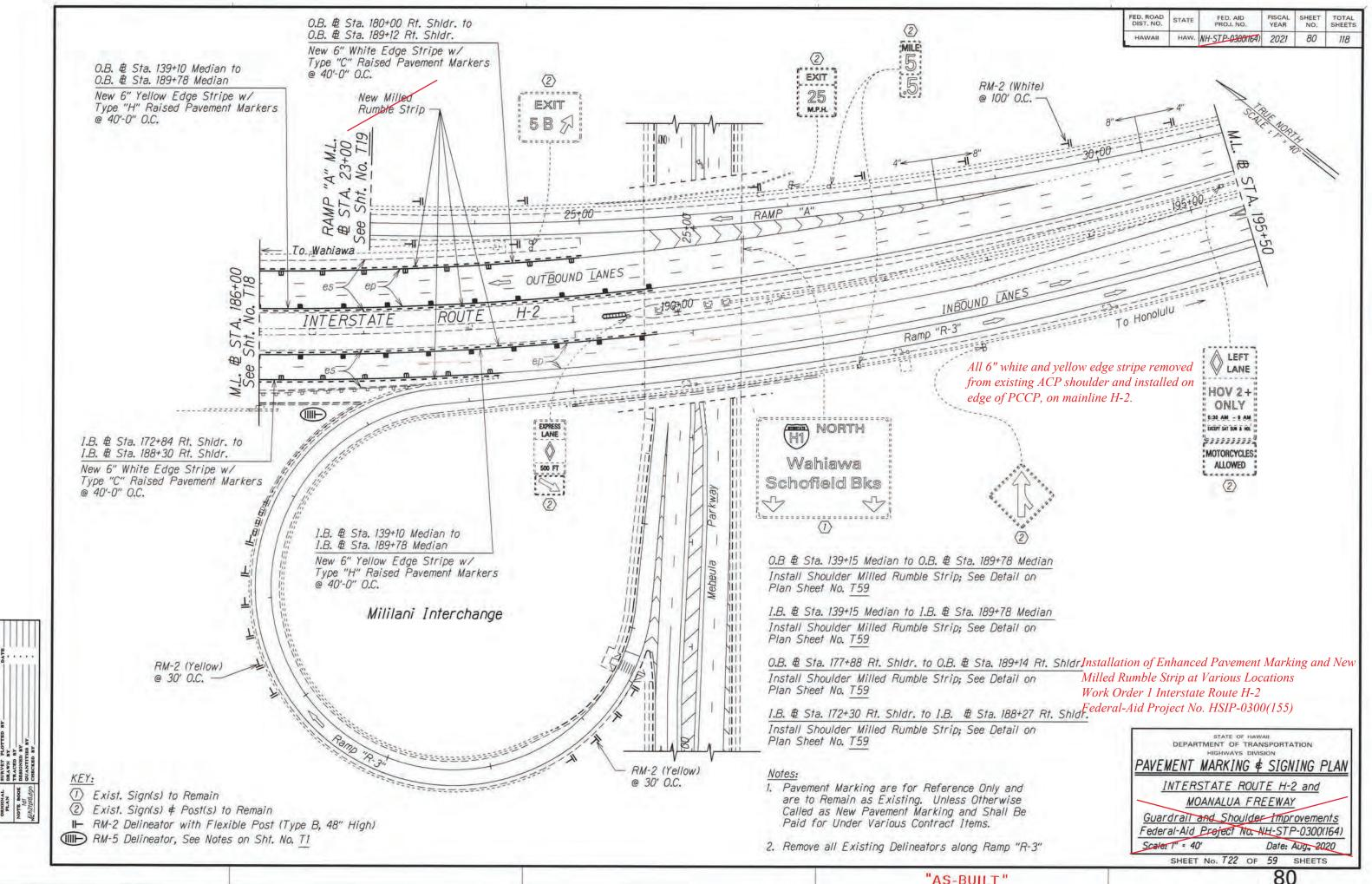


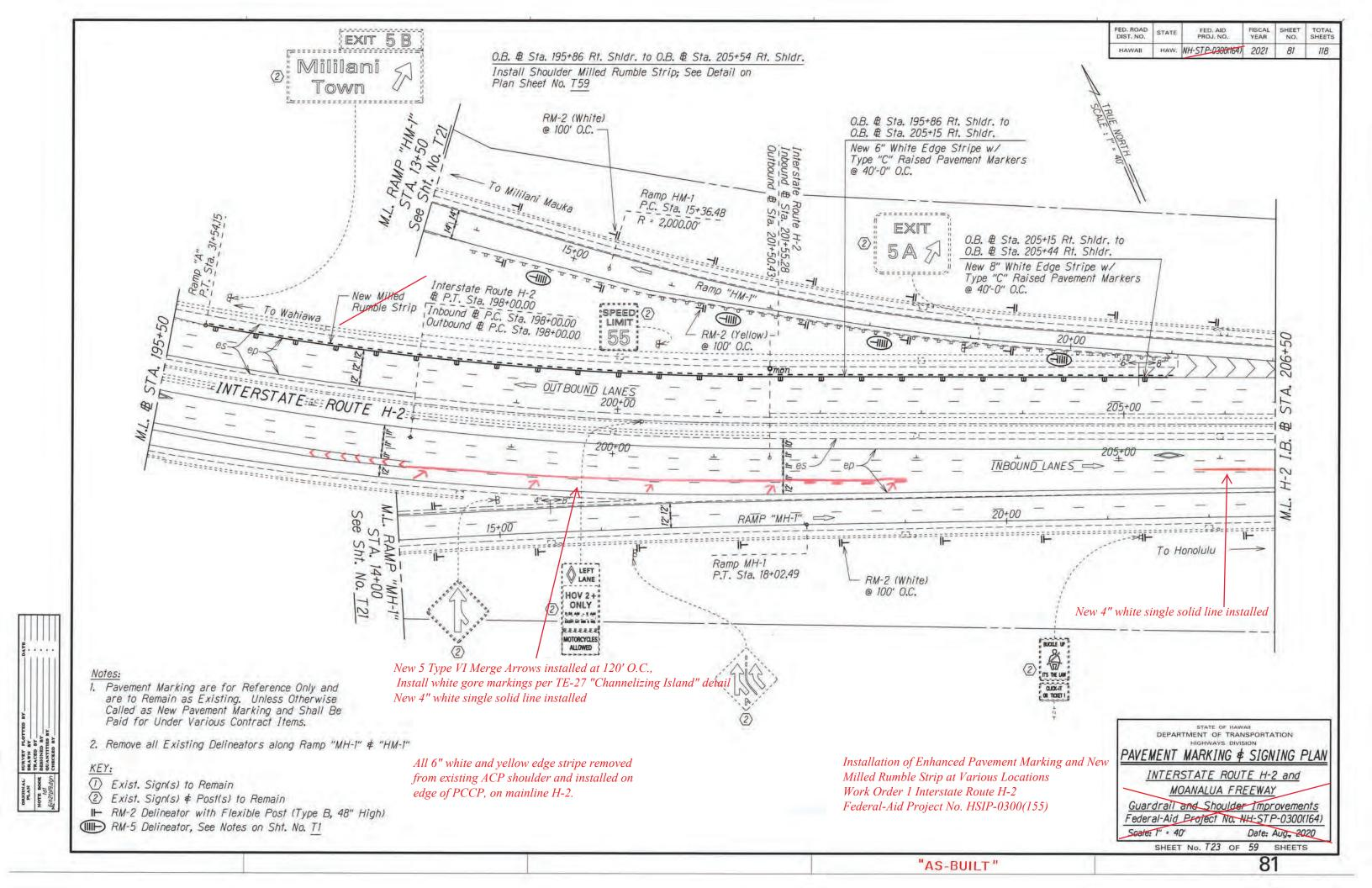
DRAWN B TRACED I DESIGNED DESIGNED

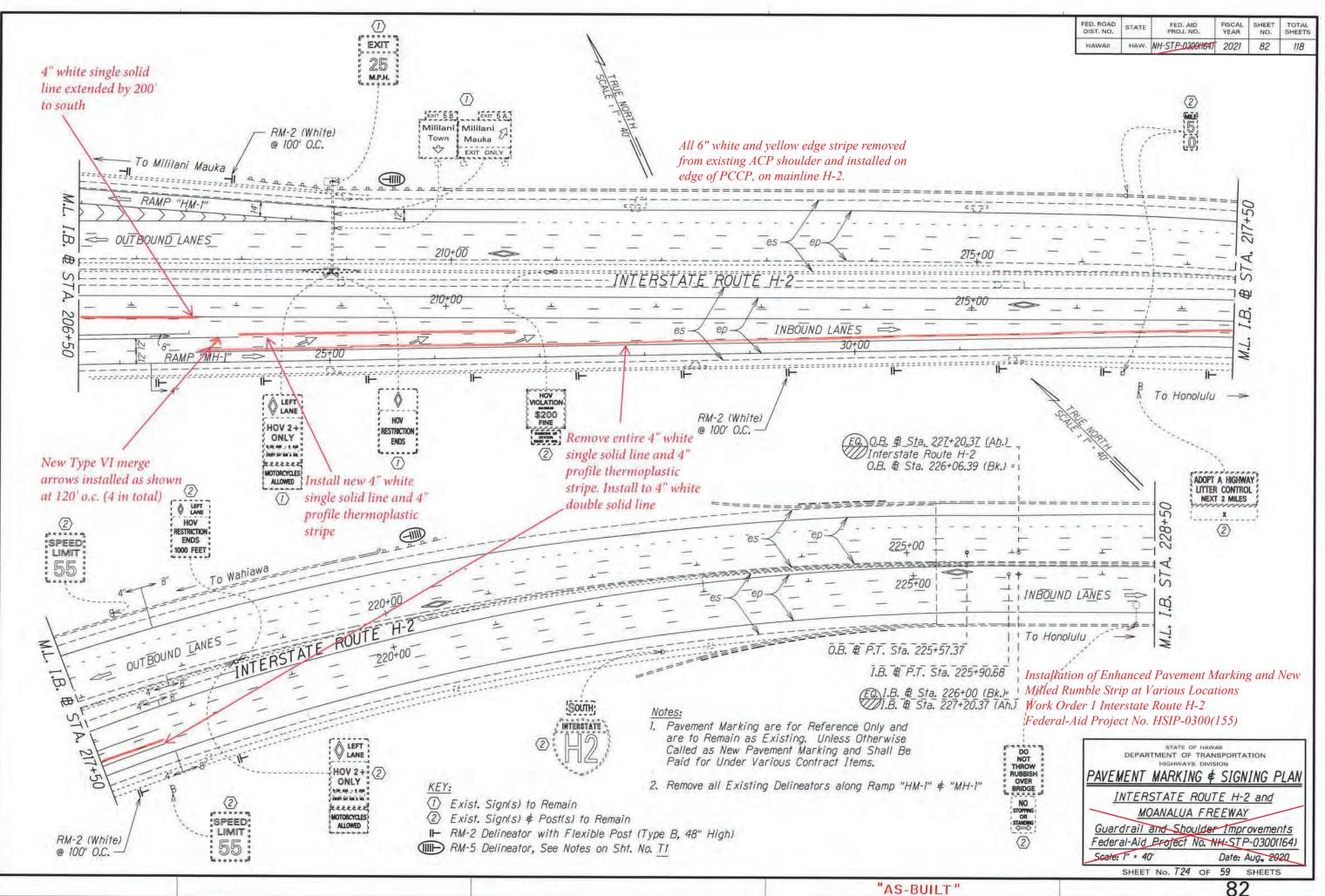


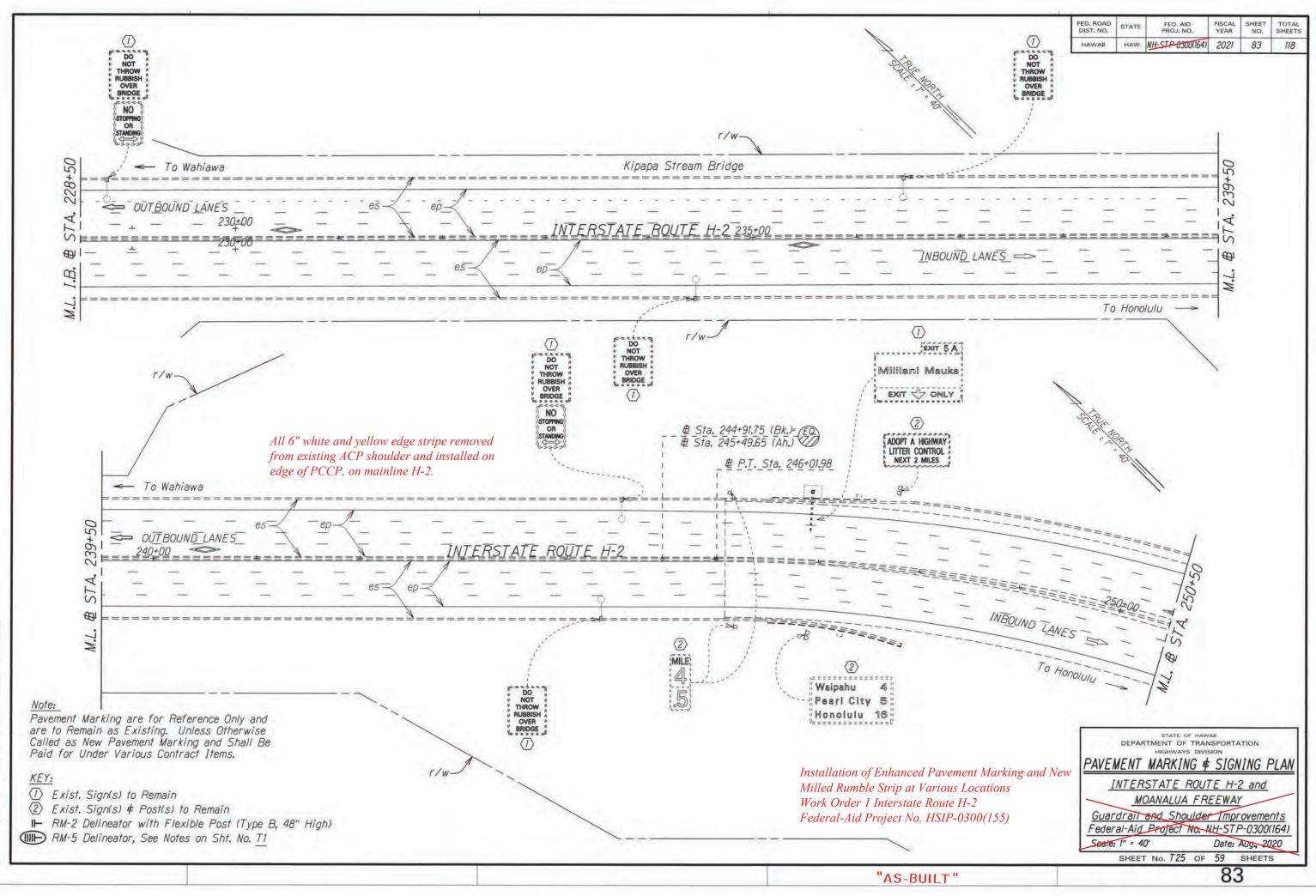




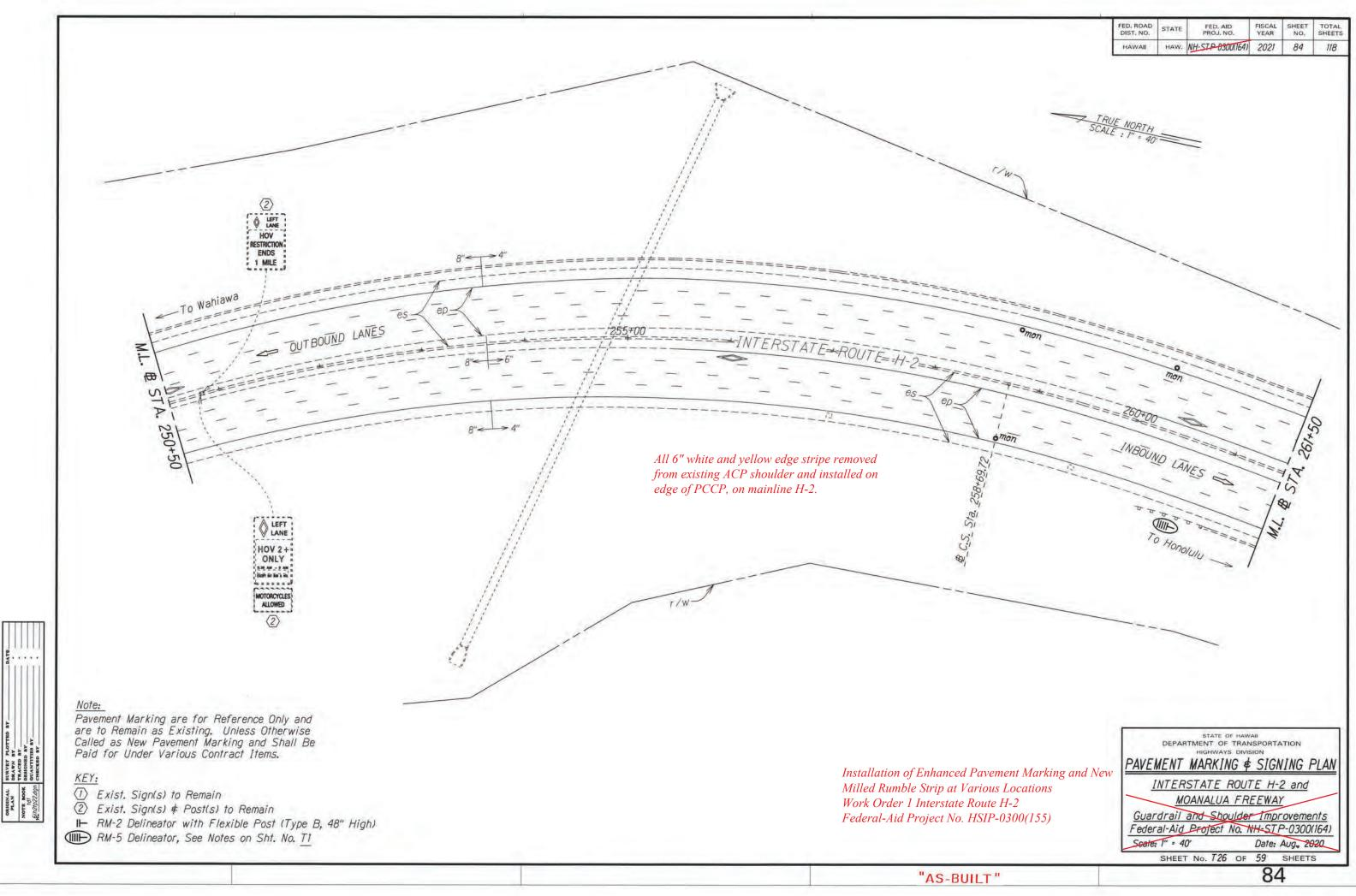


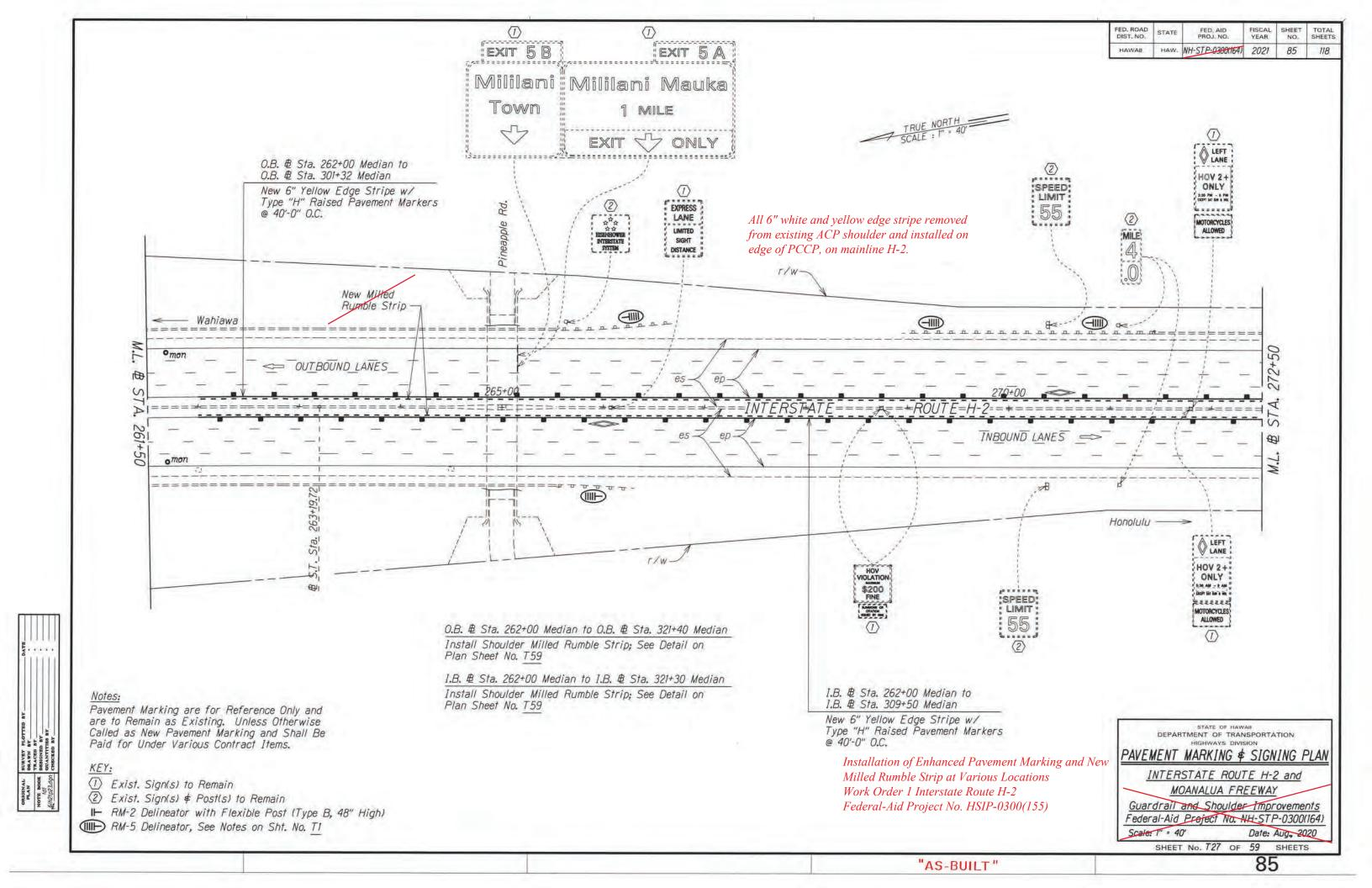


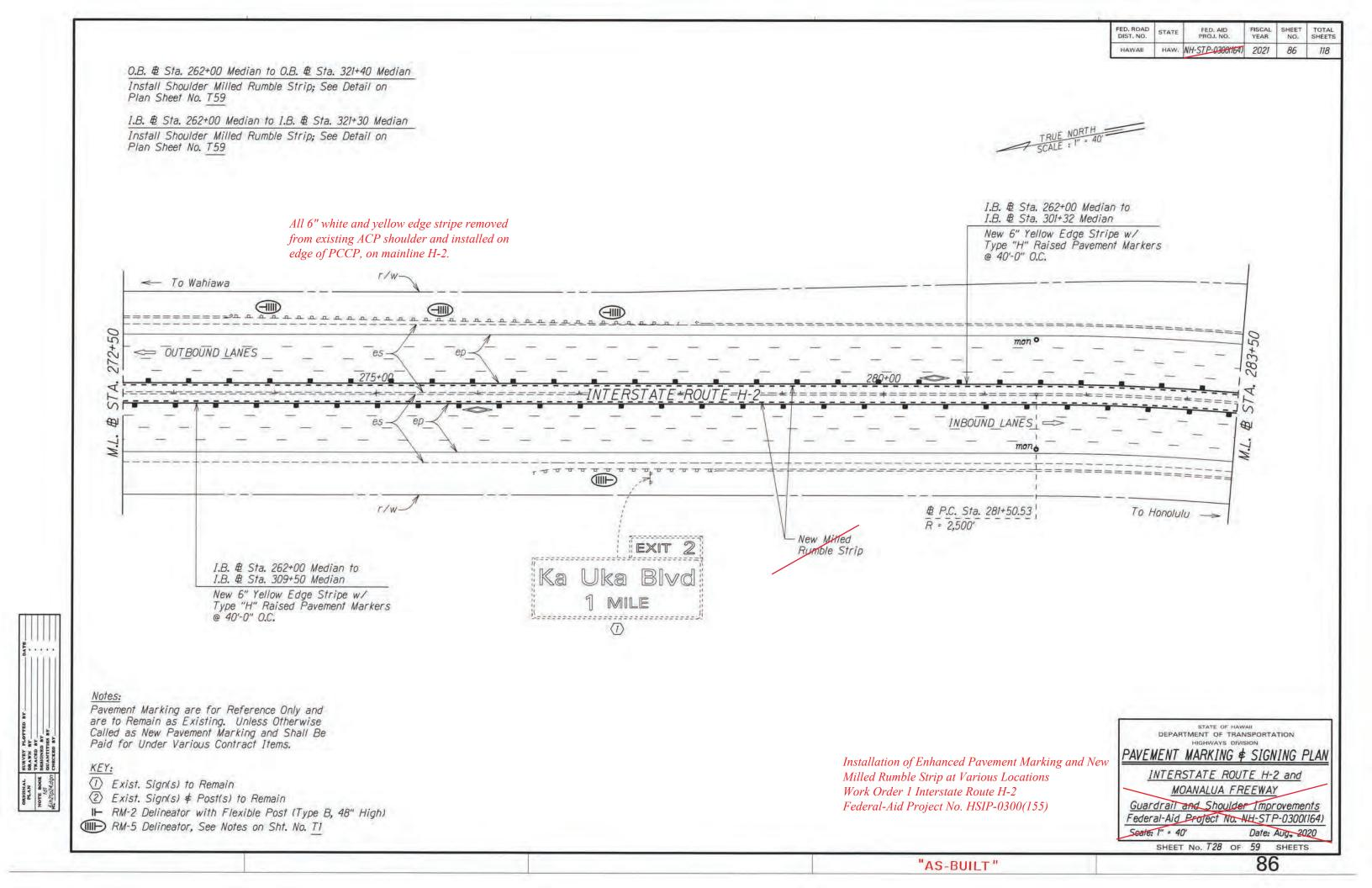


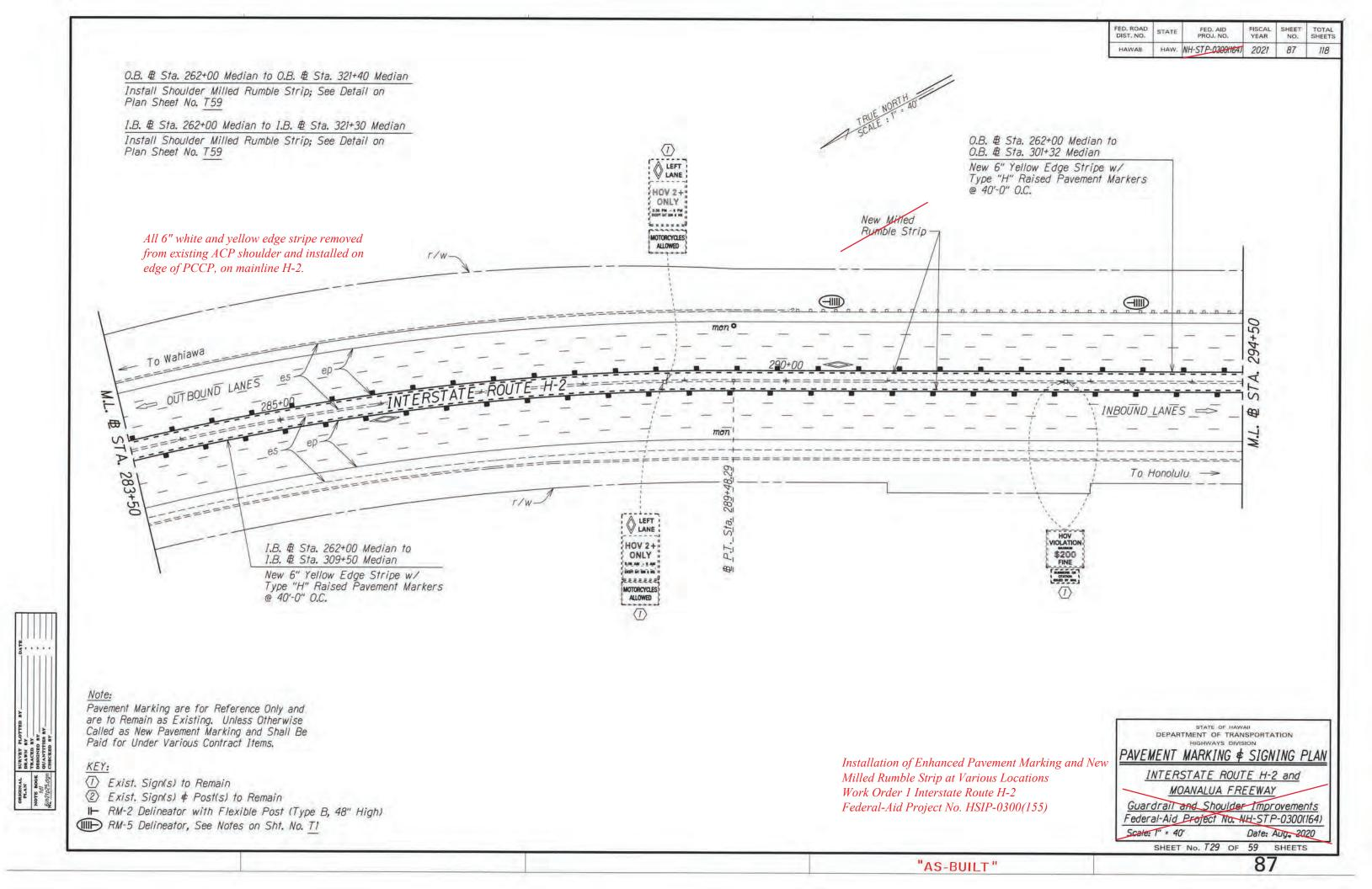


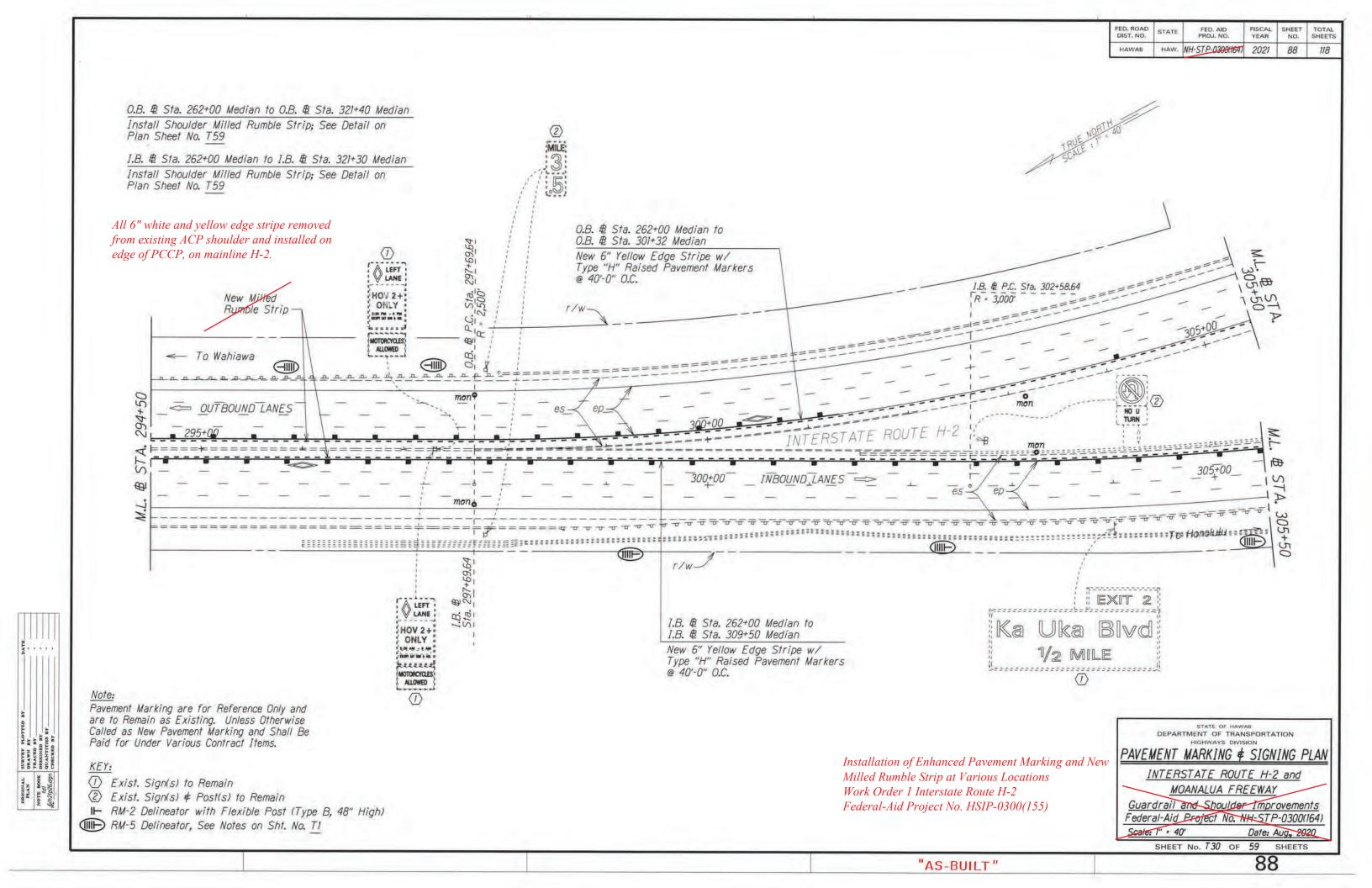
ORIGINAL SURVEY PLOTTED BY PLAN DRAWN BY NOTE BOOK DRAGED BY NÊMÊTÊÊÜLÎGI CHRCKED BY NÊMÊTÊÊÜLÎGI CHRCKED BY

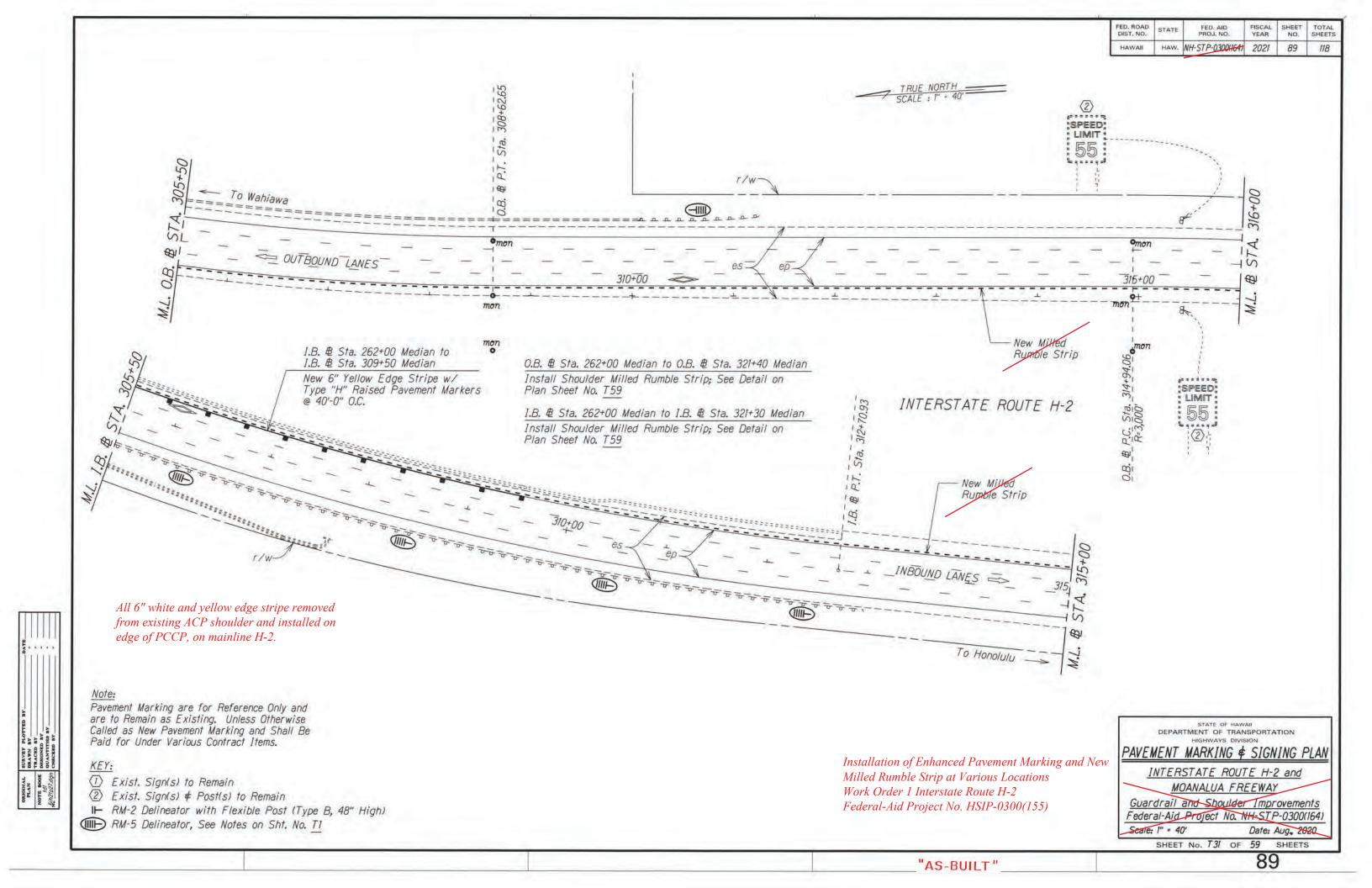


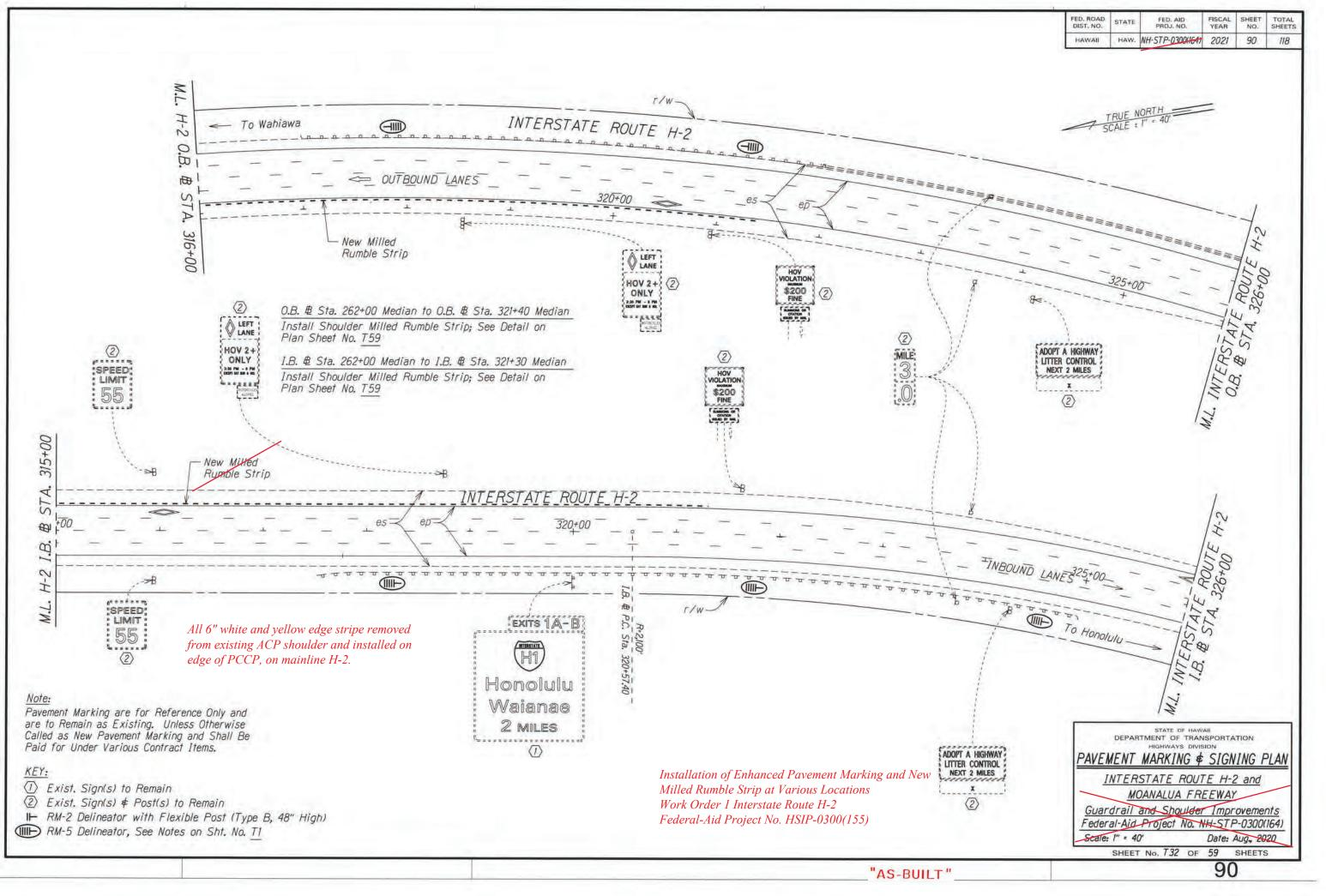












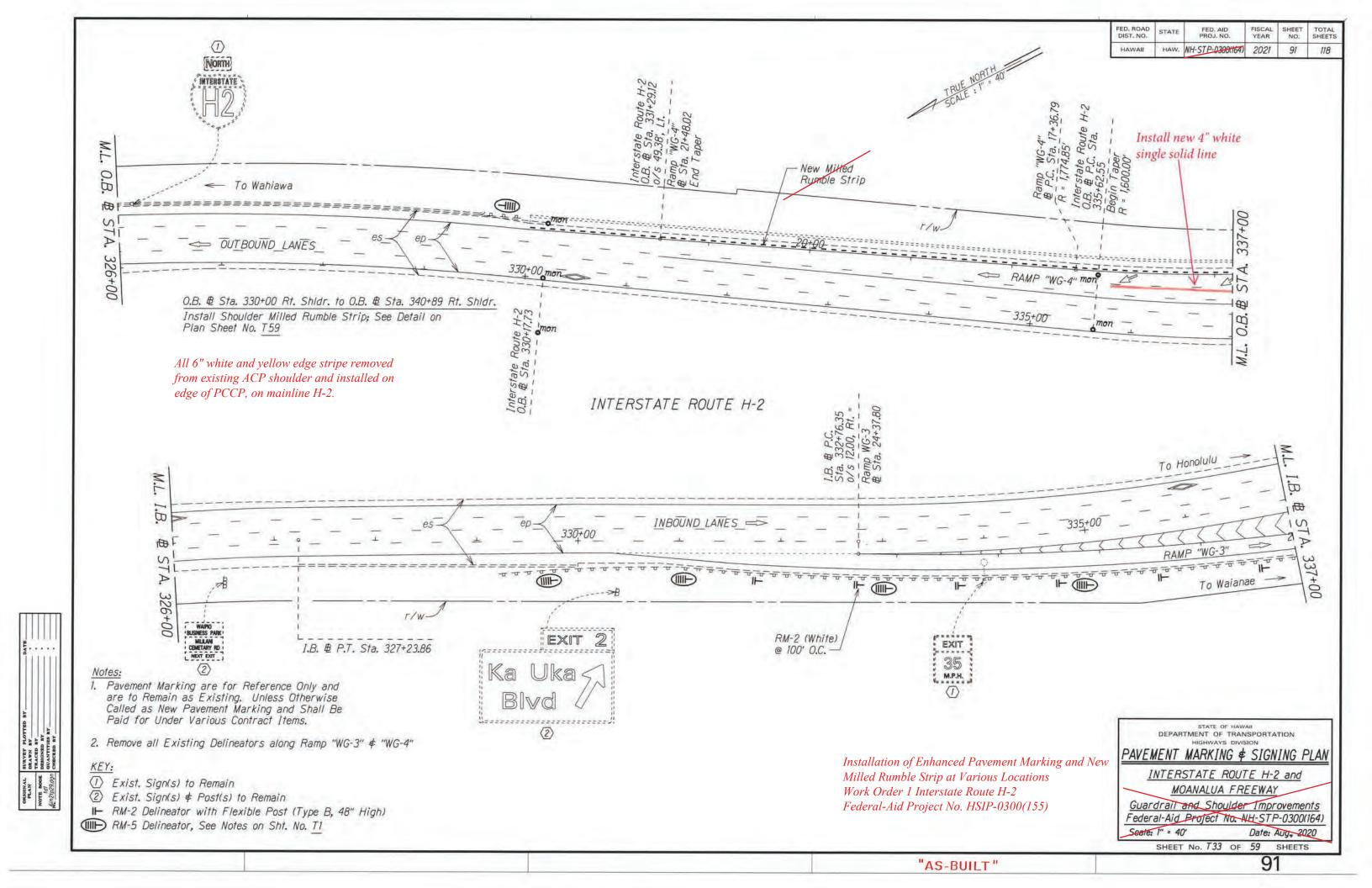
F ....

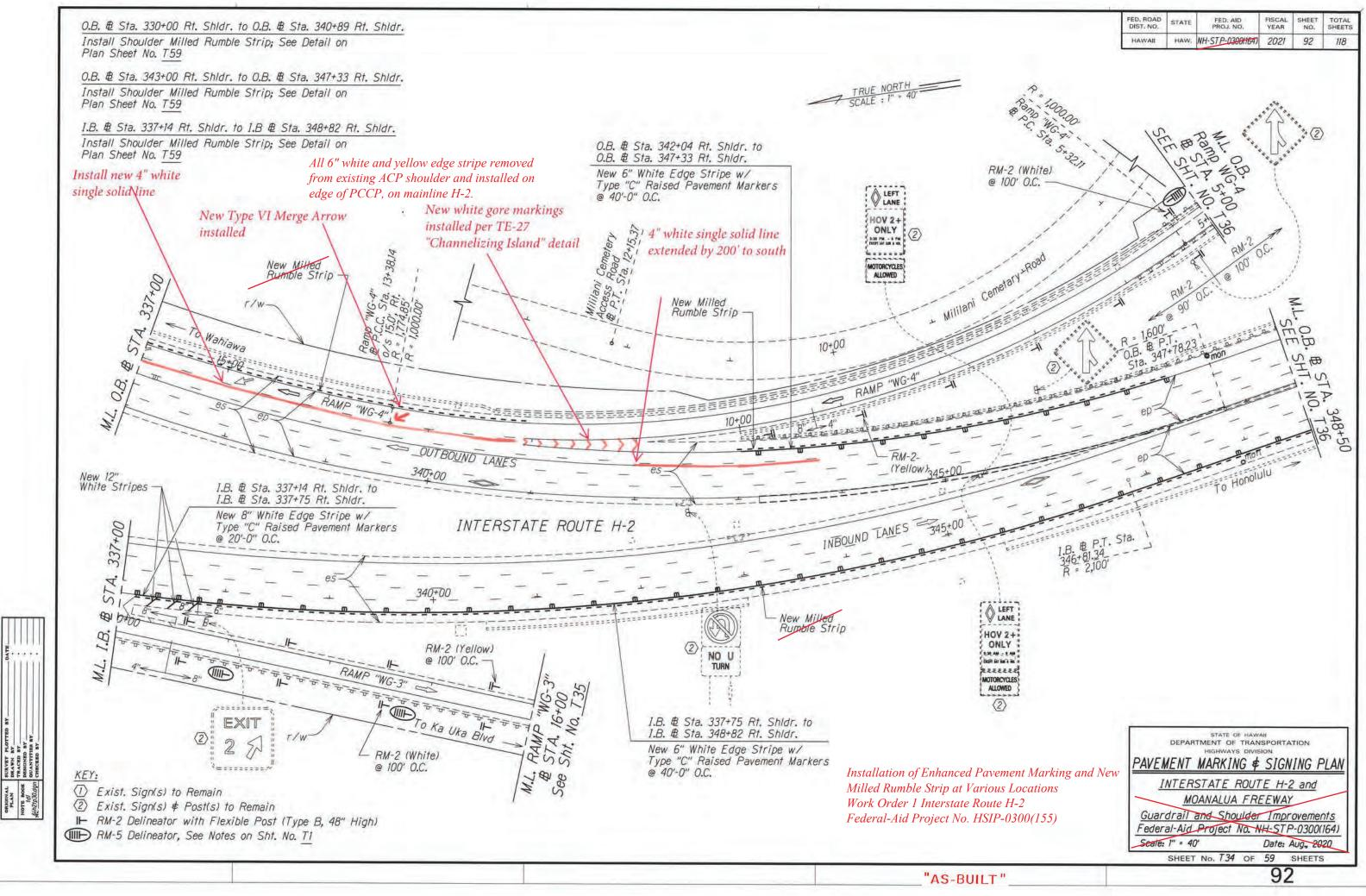
111

PLA BY BY BY BY

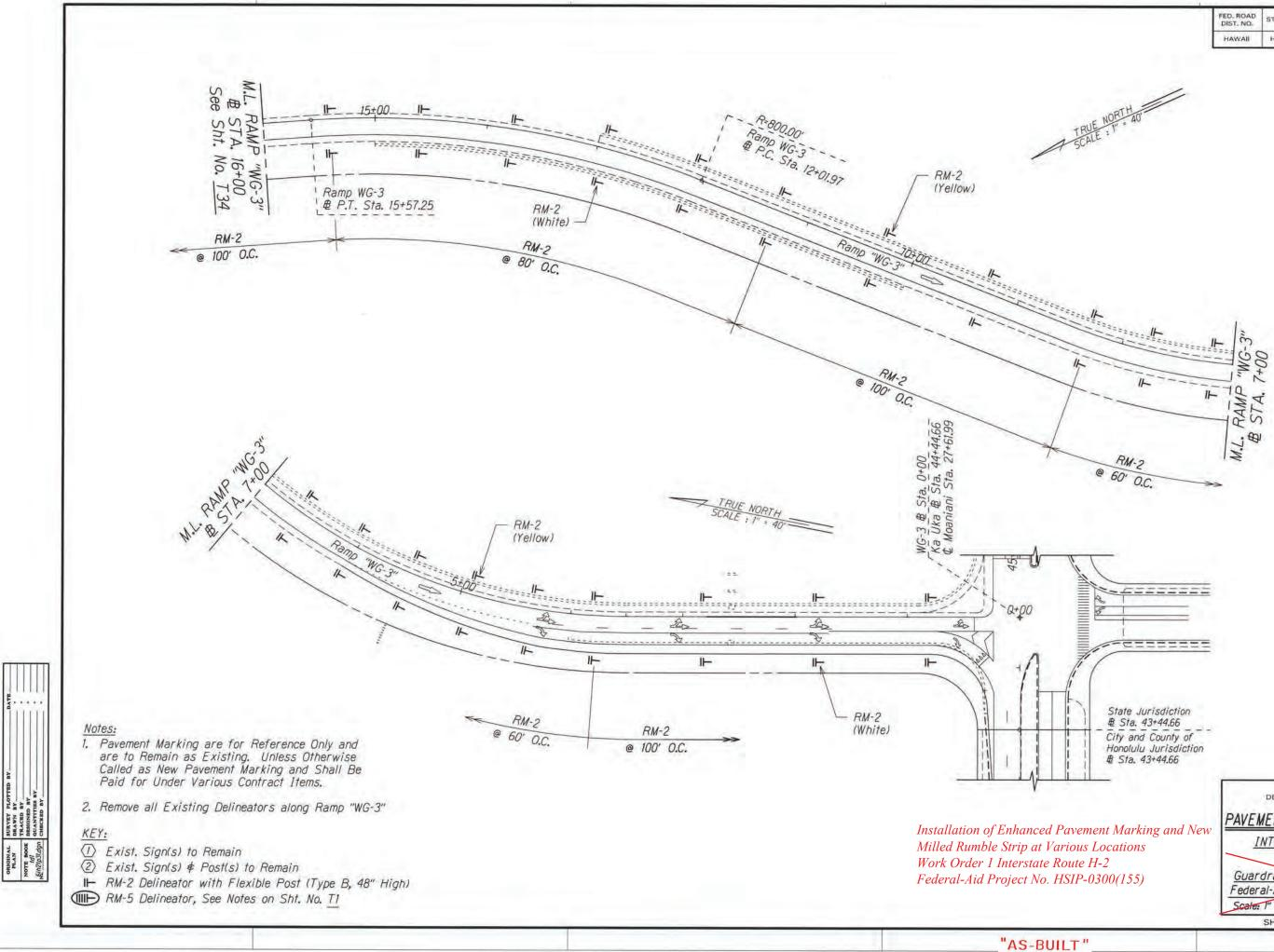
SURVEY P DRAWN B TRACED B DESIONED OUANTITI CHECKED

PLAN PLAN NOTE BOOK tdl Gin21028.dgn



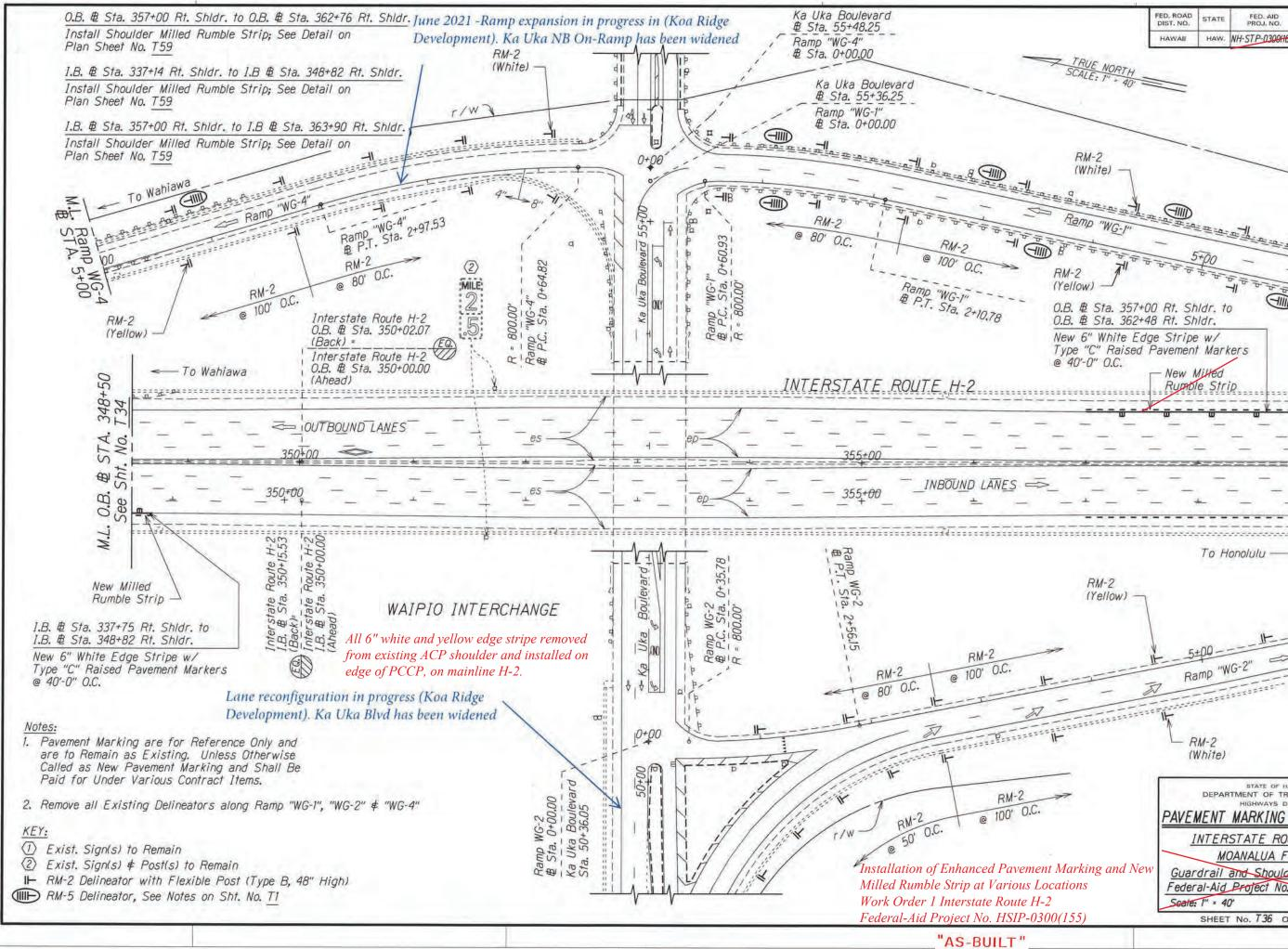


F ....



FED. ROAD DIST. NO.	STATE	FED. AID PROJ. NO.	FISCAL YEAR	SHEET NO.	TOTAL
HAWAII	HAW.	NH-STP-0300(164)	2021	93	118

STATE OF HAWAII DEPARTMENT OF TRANSPORTATION PAVEMENT MARKING & SIGNING PLAN INTERSTATE ROUTE H-2 and MOANALUA FREEWAY Guardrail and Shoulder Improvements Federal-Aid Project No. NH-STP-0300(164) Scale: 1" = 40' Date: Aug., 2020 SHEET No. 735 OF 59 SHEETS 93



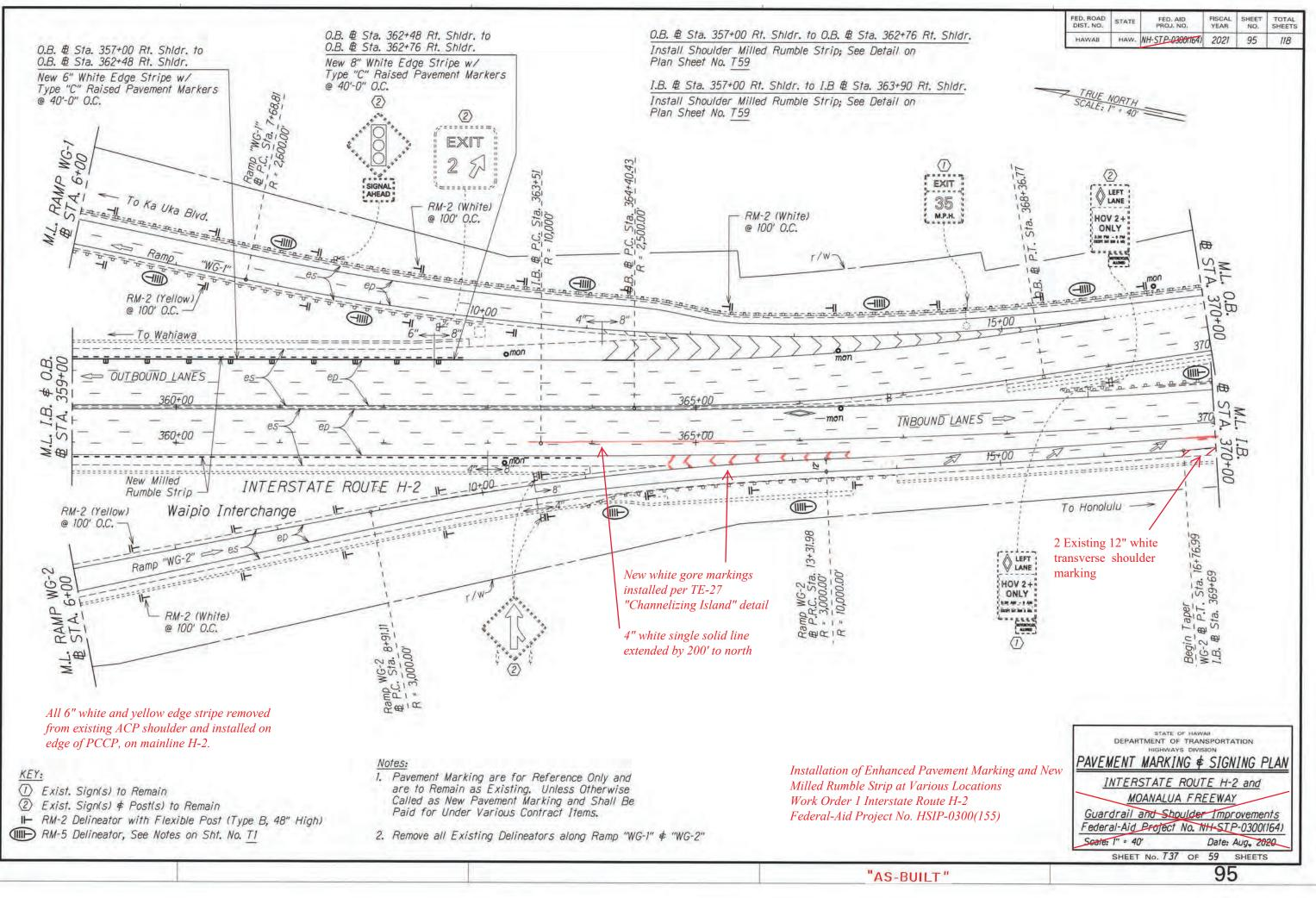
. . . . .

AN NA NA

SURVEY P DRAWN B TRACED B DESIGNED QUANTITI CHECKED

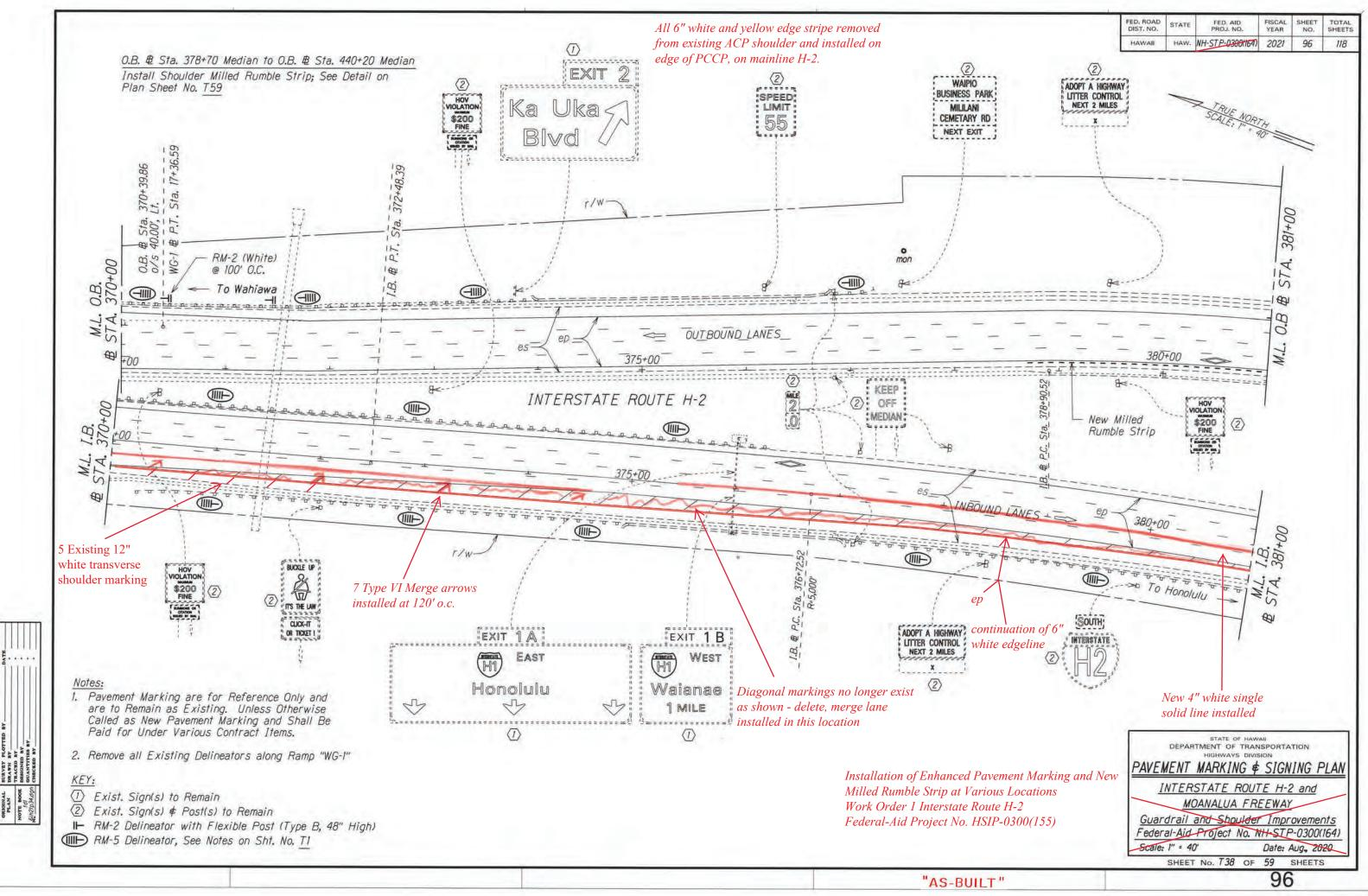
PLAN PLAN NOTE BOOK 1d1 Gih2tp32.dgn

FED. ROAD DIST. NO. FISCAL SHEET NO. TOTAL FED. AID PROJ. NO. STATE HAW. NH-STP-0300(164) 2021 118 HAWAI 94 TRUE NORTH SCALE: T" = 40" Ramp "WG-1" (あるのをはのであるのである) 0 25 RM-2 (Yellow) N.C. JIII 0.B. ₱ Sta. 357+00 Rt. Shldr. to 0.B. # Sta. 362+48 Rt. Shldr. New 6" White Edge Stripe w/ Type "C" Raised Pavement Markers @ 40'-0" O.C. 359+00 New Milled Ruppole Strip ..... S B m 0° -I.B To Honolulu -M.L. RM-2 (Yellow) WG-900 Å 0 Sta N. STATE OF HAWAII DEPARTMENT OF TRANSPORTATION PAVEMENT MARKING & SIGNING PLAN INTERSTATE ROUTE H-2 and MOANALUA FREEWAY Guardrail and Shoulder Improvements Federal-Aid Project No. NH-STP-0300(164) Scale: 1" = 40' Date: Aug., 2020 SHEET No. 736 OF 59 SHEETS 94



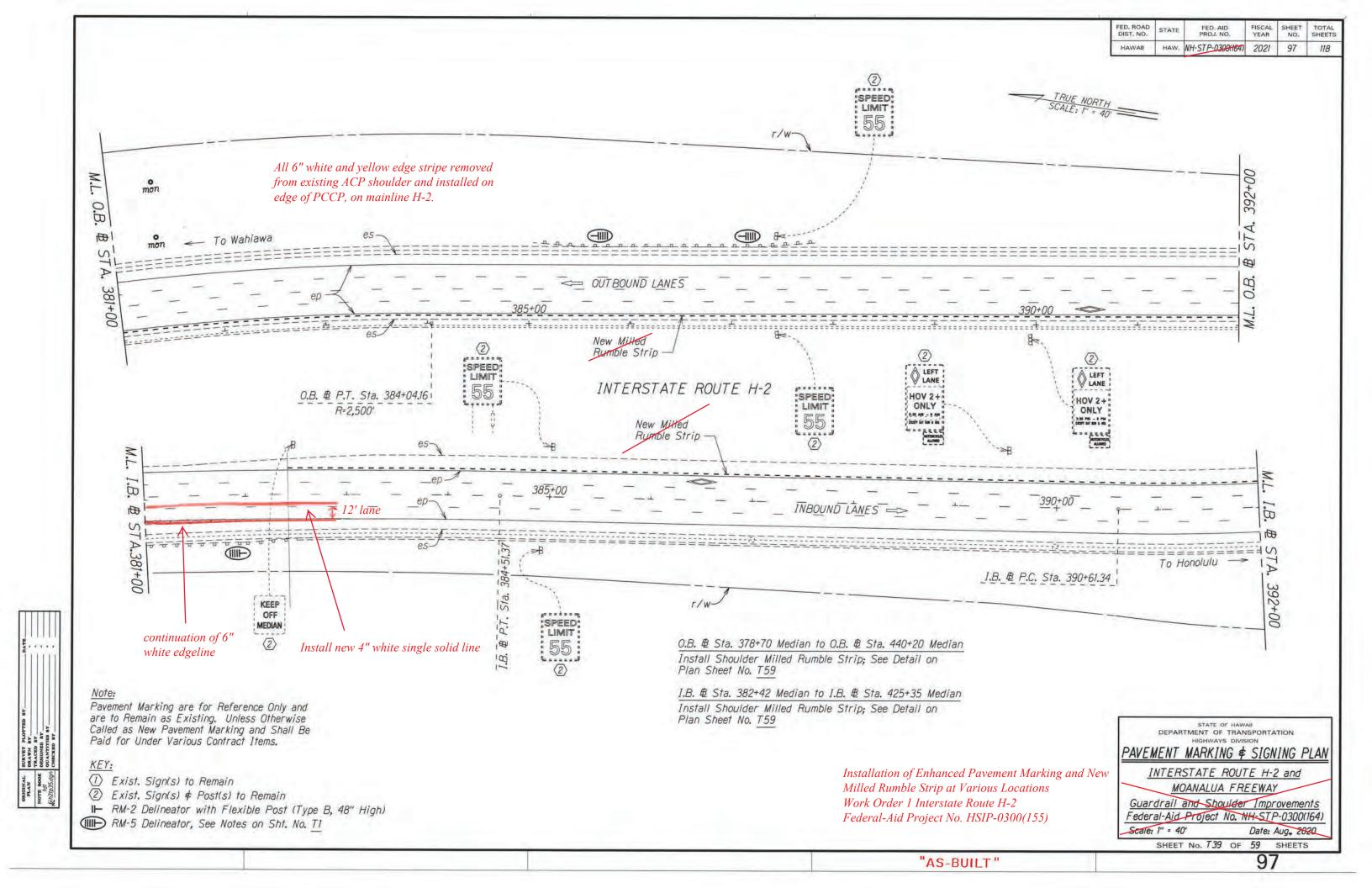
Ş .....

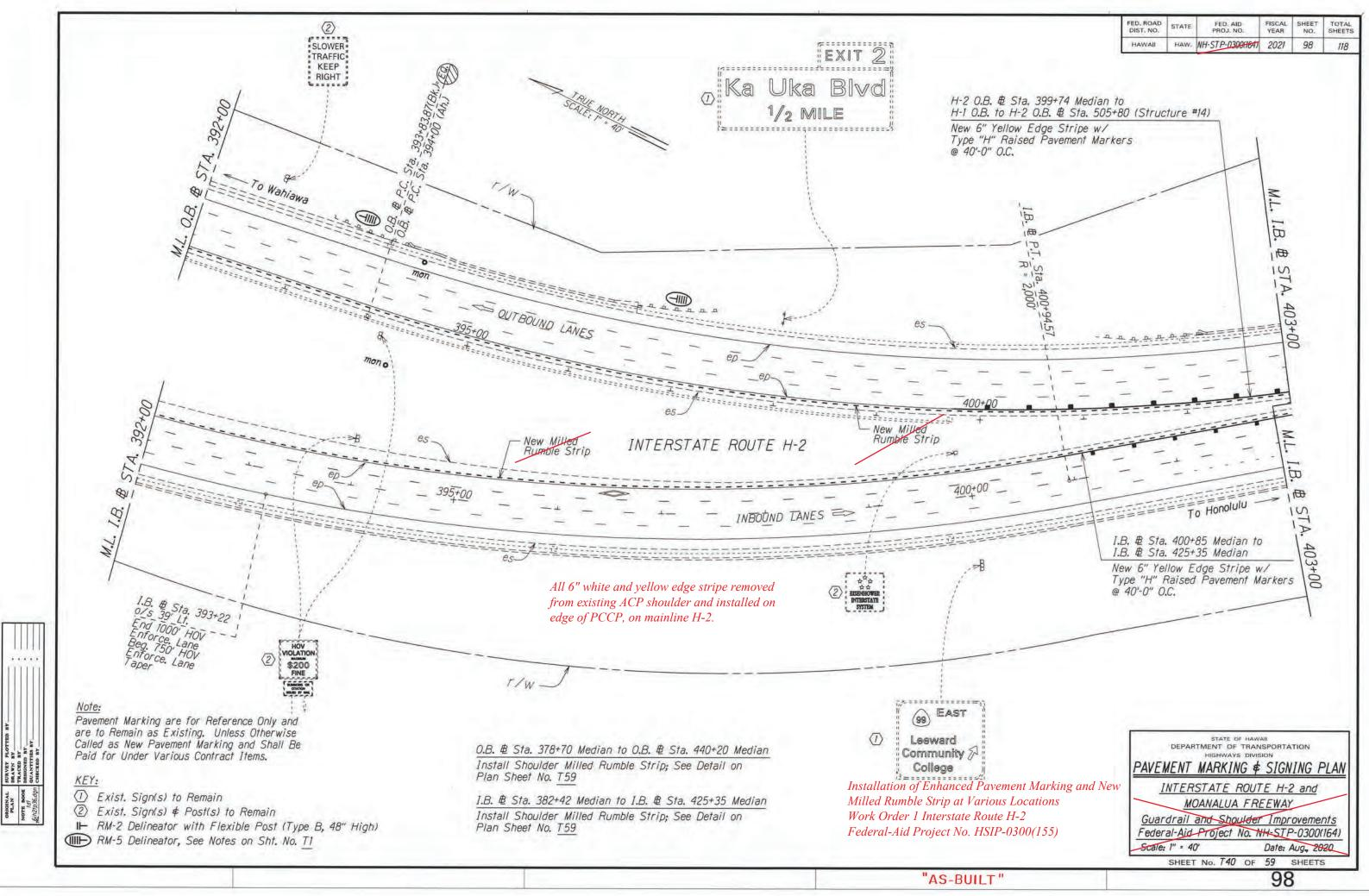
PLOT BY BY BY TTES BURVEY DRAWN TRACED DESIONED OUANTIT CHECKED



AT.

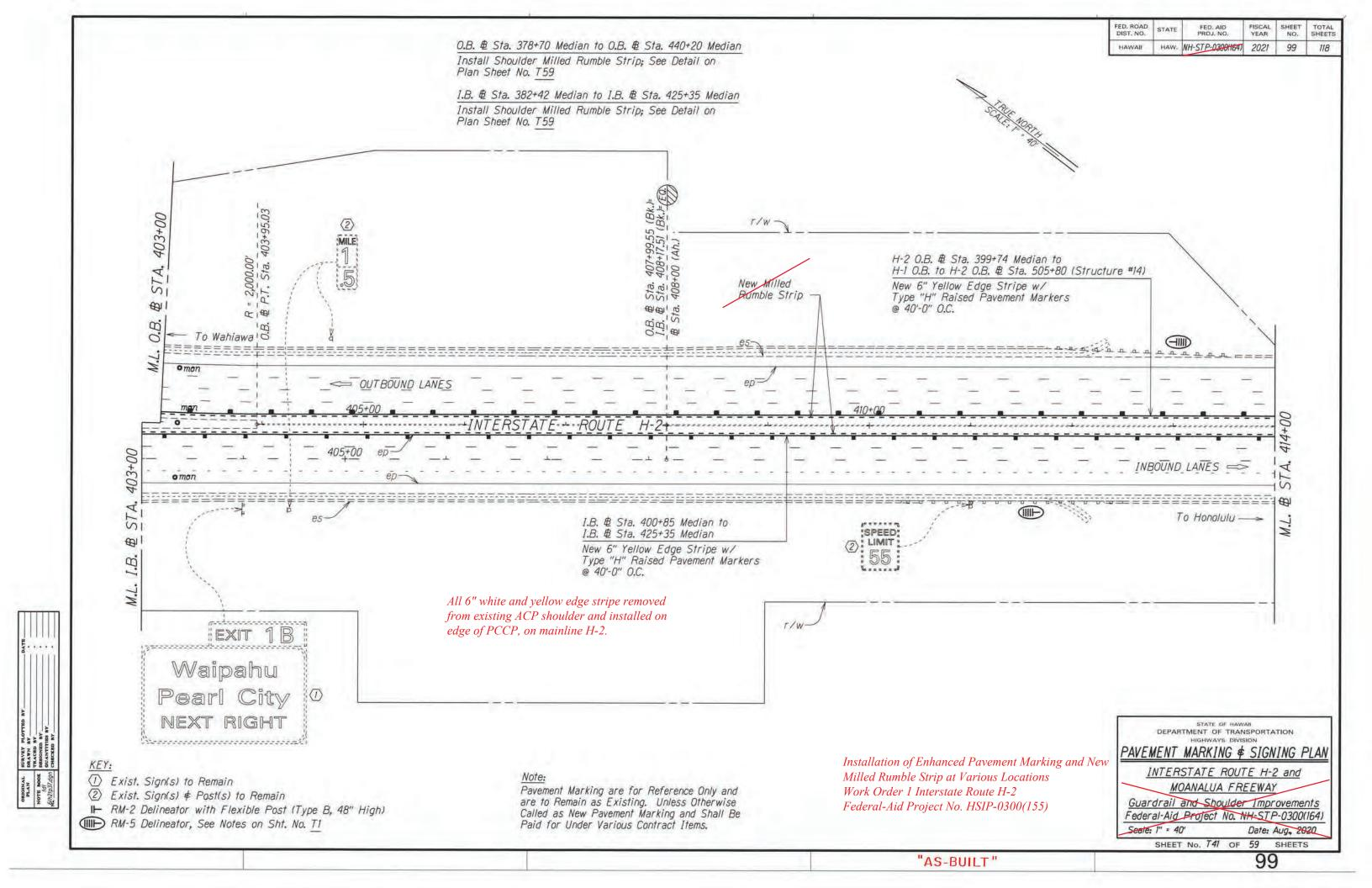
SURVEY PLOT DRAWN NY TRACED BY DESIGNED NY QUANTITIES B

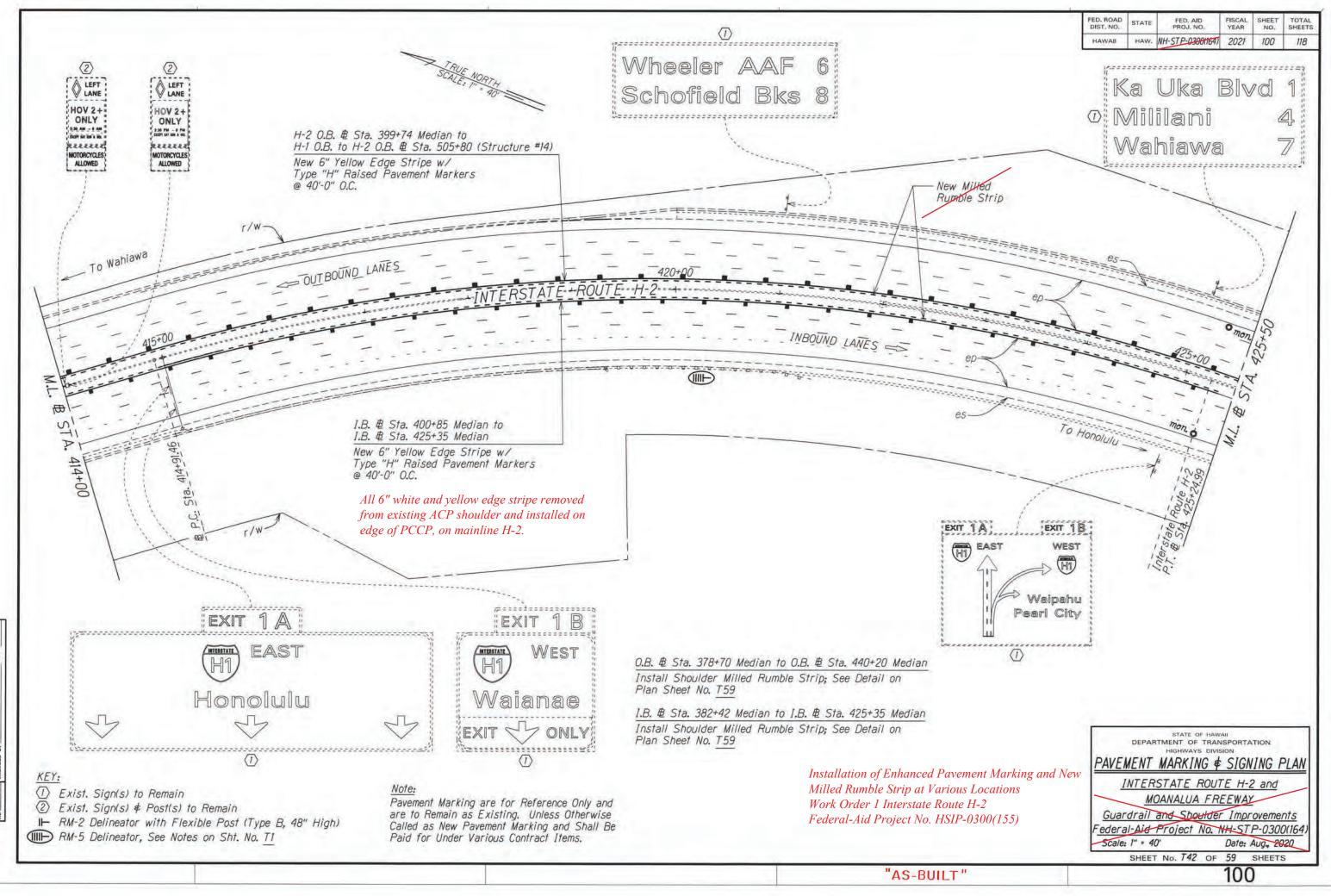




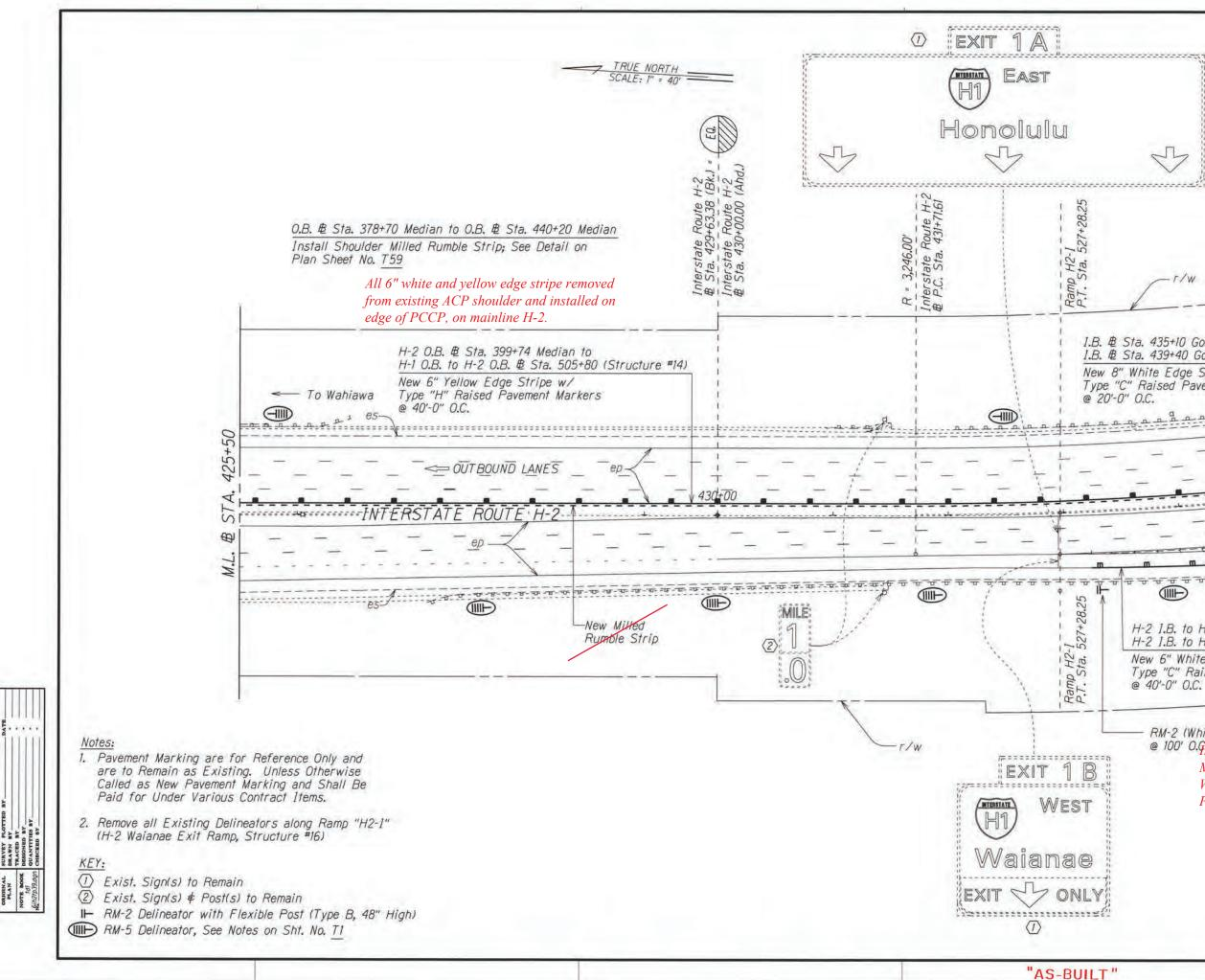
....

IIII

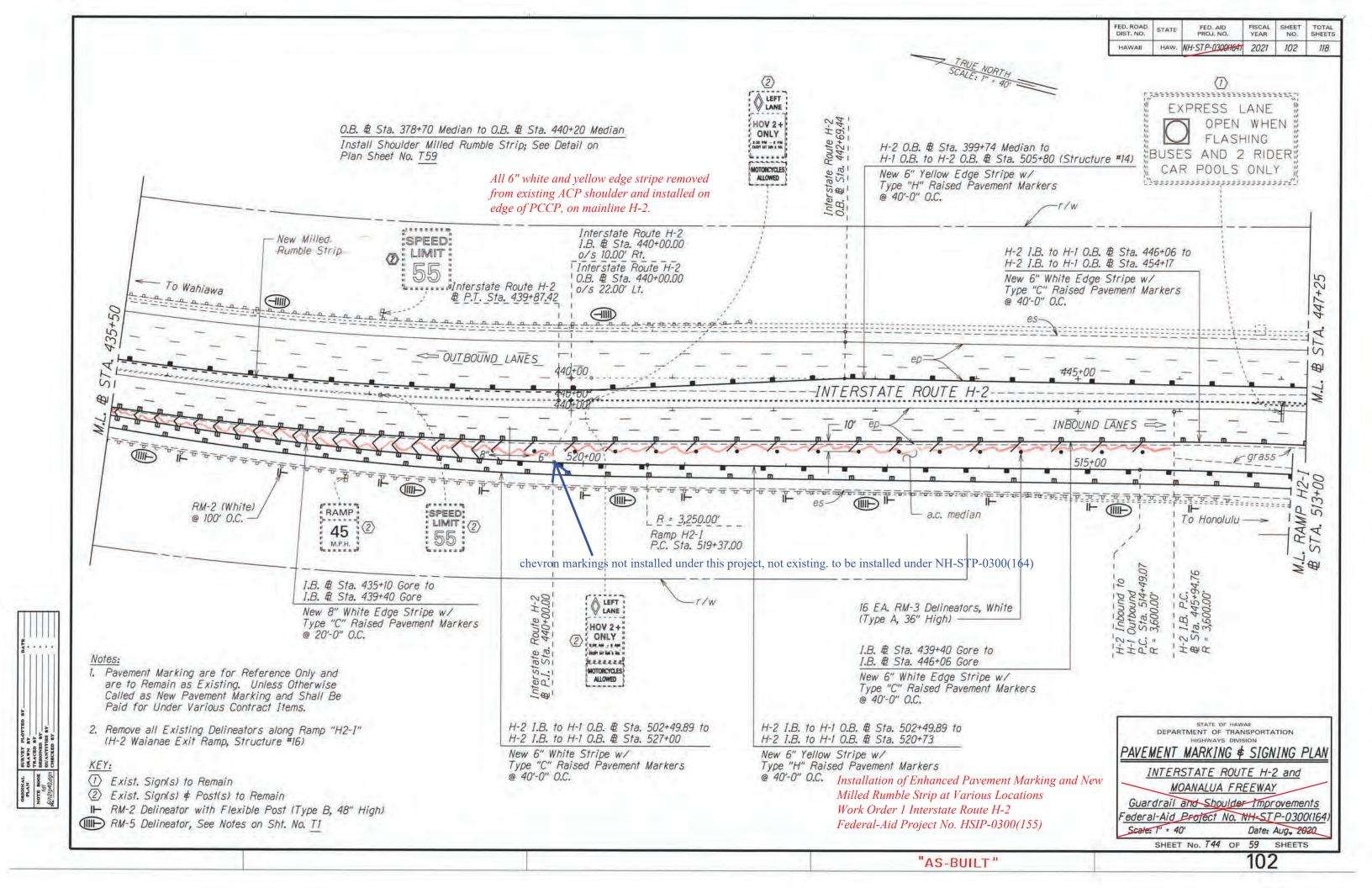


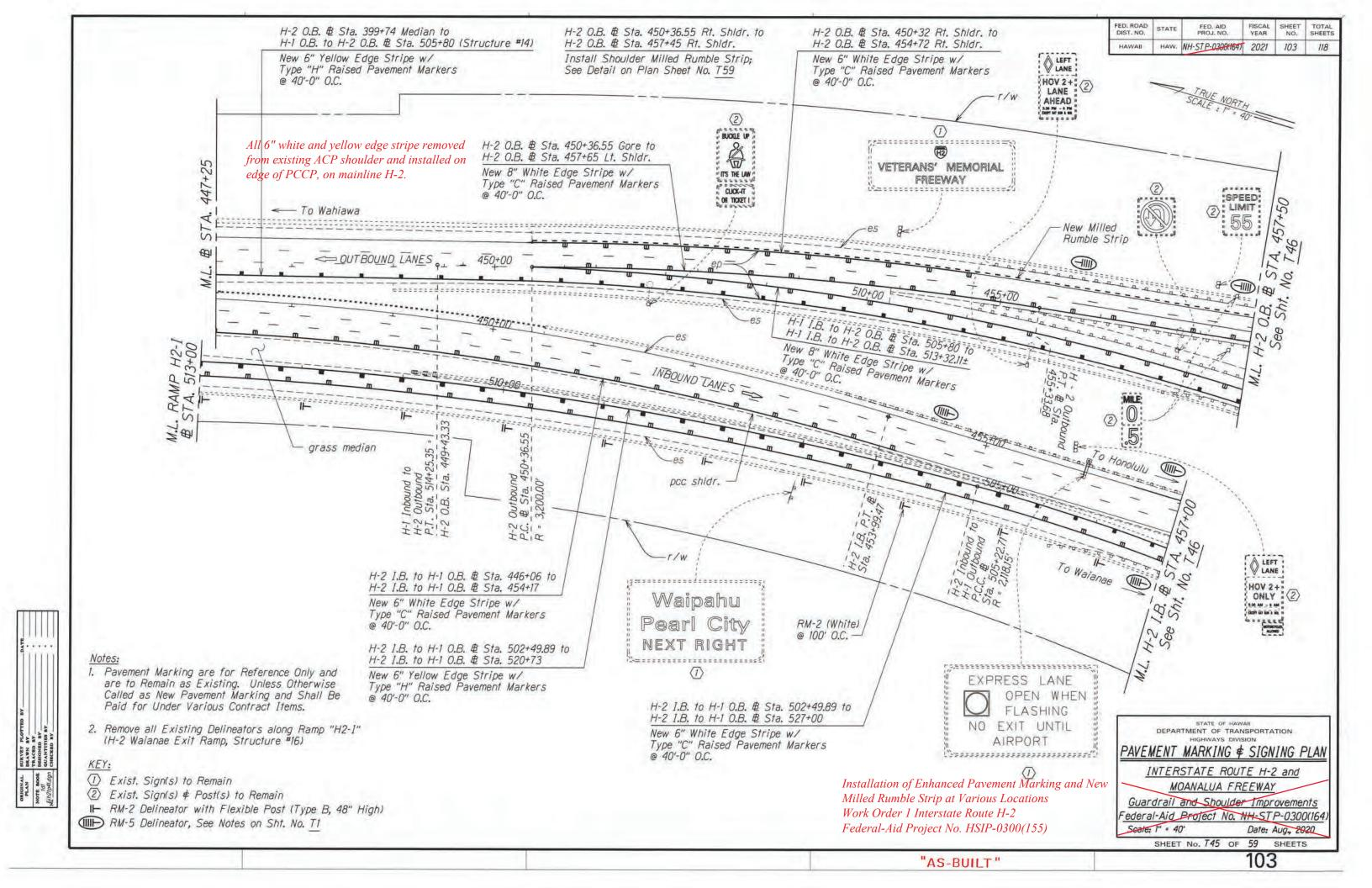


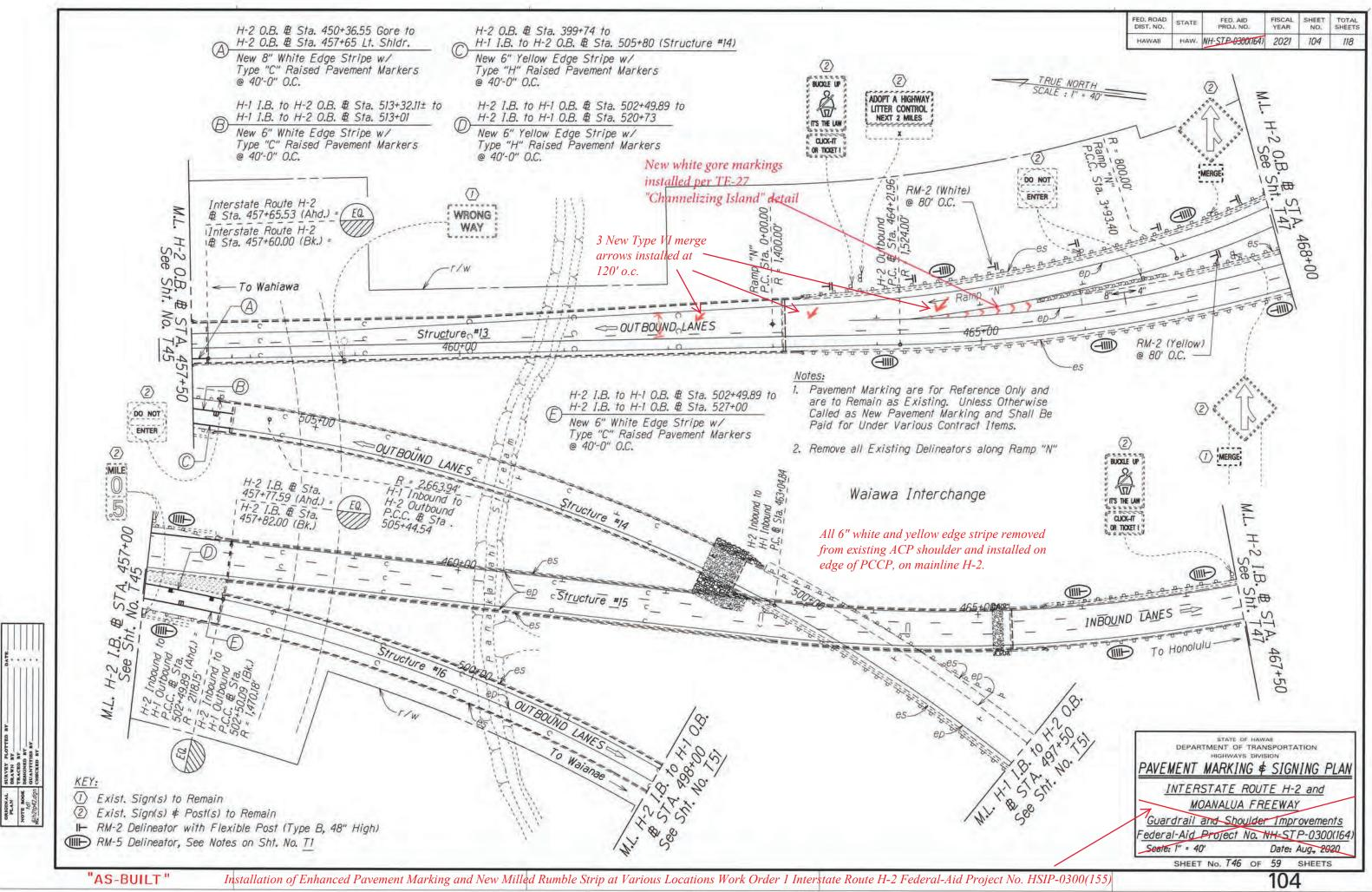
BURVEY DRAWN TRACED DESIGNEI QUANTIT



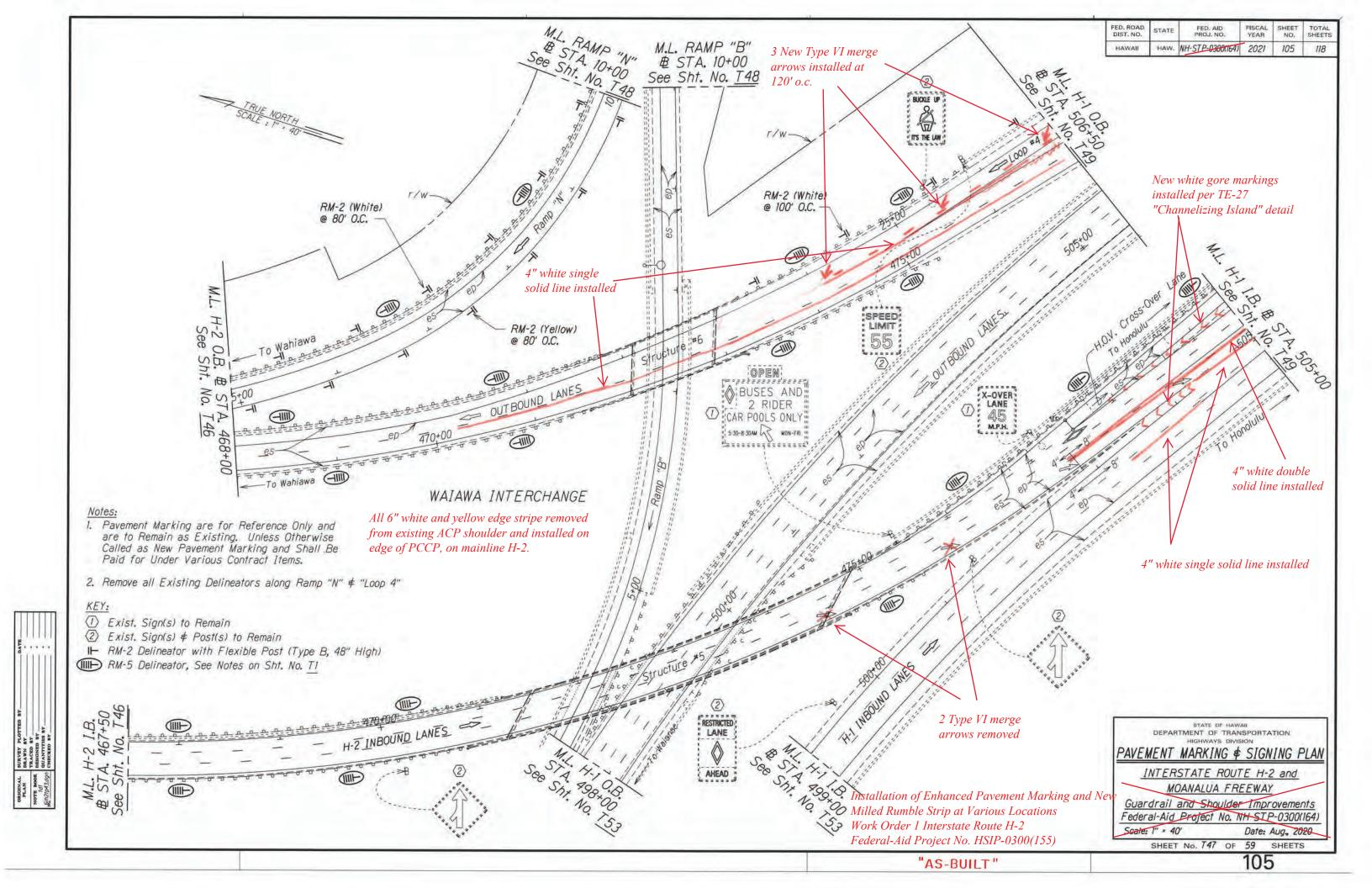
FED. ROAD DIST. NO. FED. AID PROJ. NO. FISCAL SHEET NO. TOTAL STATE HAW. NH-STP-03004641 2021 101 118 HAWAU JL r/w 1.B. # Sta. 435+10 Gore to I.B. # Sta. 439+40 Gore New 8" White Edge Stripe w/ Type "C" Raised Pavement Markers A N-L 1 B In NROUND 50 To Honolulu -H-2 I.B. to H-1 O.B. ₱ Sta. 502+49.89 to H-2 I.B. to H-1 O.B. ₱ Sta. 527+00 New 6" White Stripe w/ Type "C" Raised Pavement Markers @ 40'-0" O.C. RM-2 (White) @ 100' O.Gnstallation of Enhanced Pavement Marking and New Milled Rumble Strip at Various Locations Work Order 1 Interstate Route H-2 Federal-Aid Project No. HSIP-0300(155) STATE OF HAWAII DEPARTMENT OF TRANSPORTATION PAVEMENT MARKING & SIGNING PLAN INTERSTATE ROUTE H-2 and MOANALUA FREEWAY Guardrail and Shoulder Improvements ederal-Aid Project No. NH-STP-0300(164. Scale: 1" = 40' Date: Aug., 2020 SHEET No. 743 OF 59 SHEETS 101

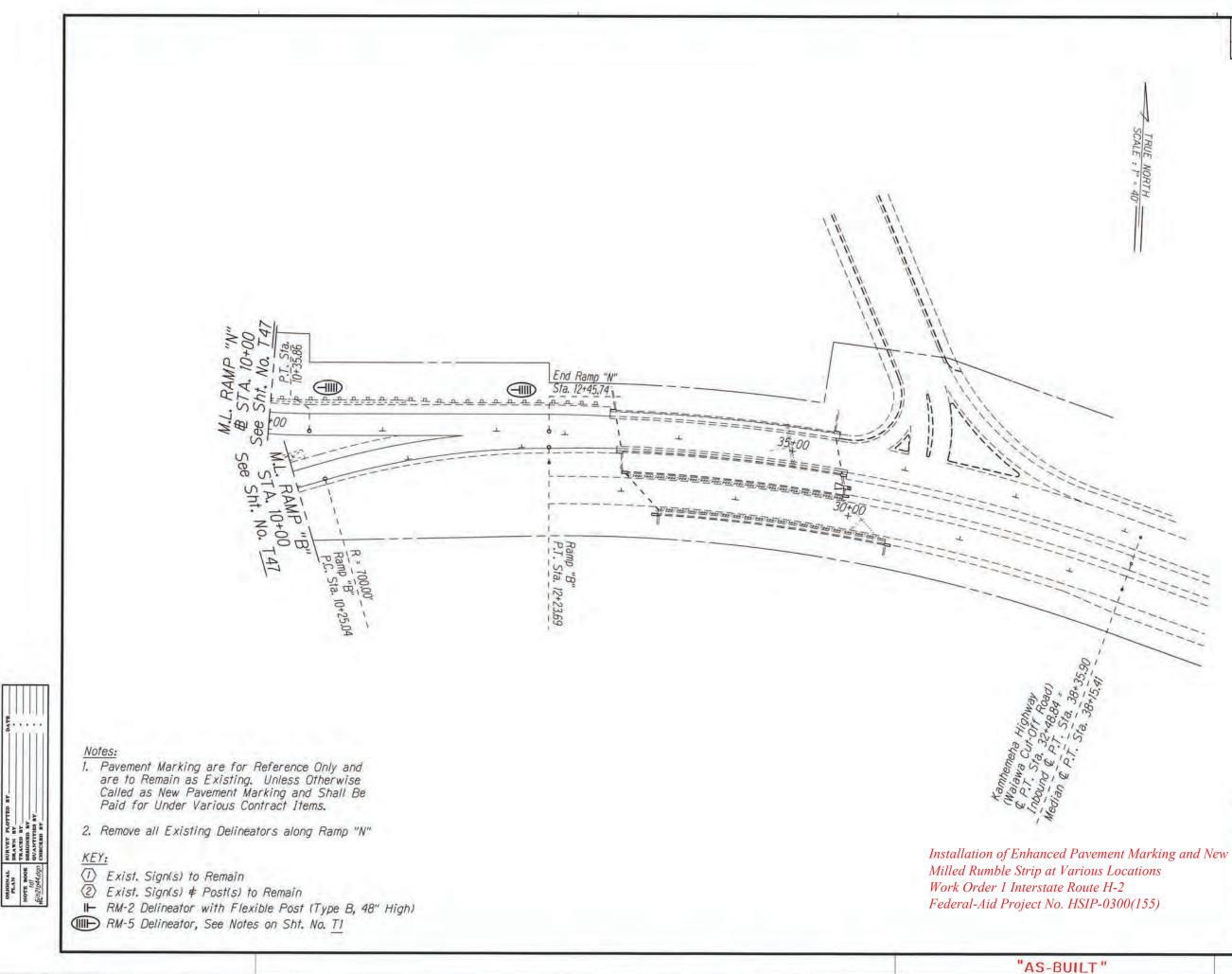






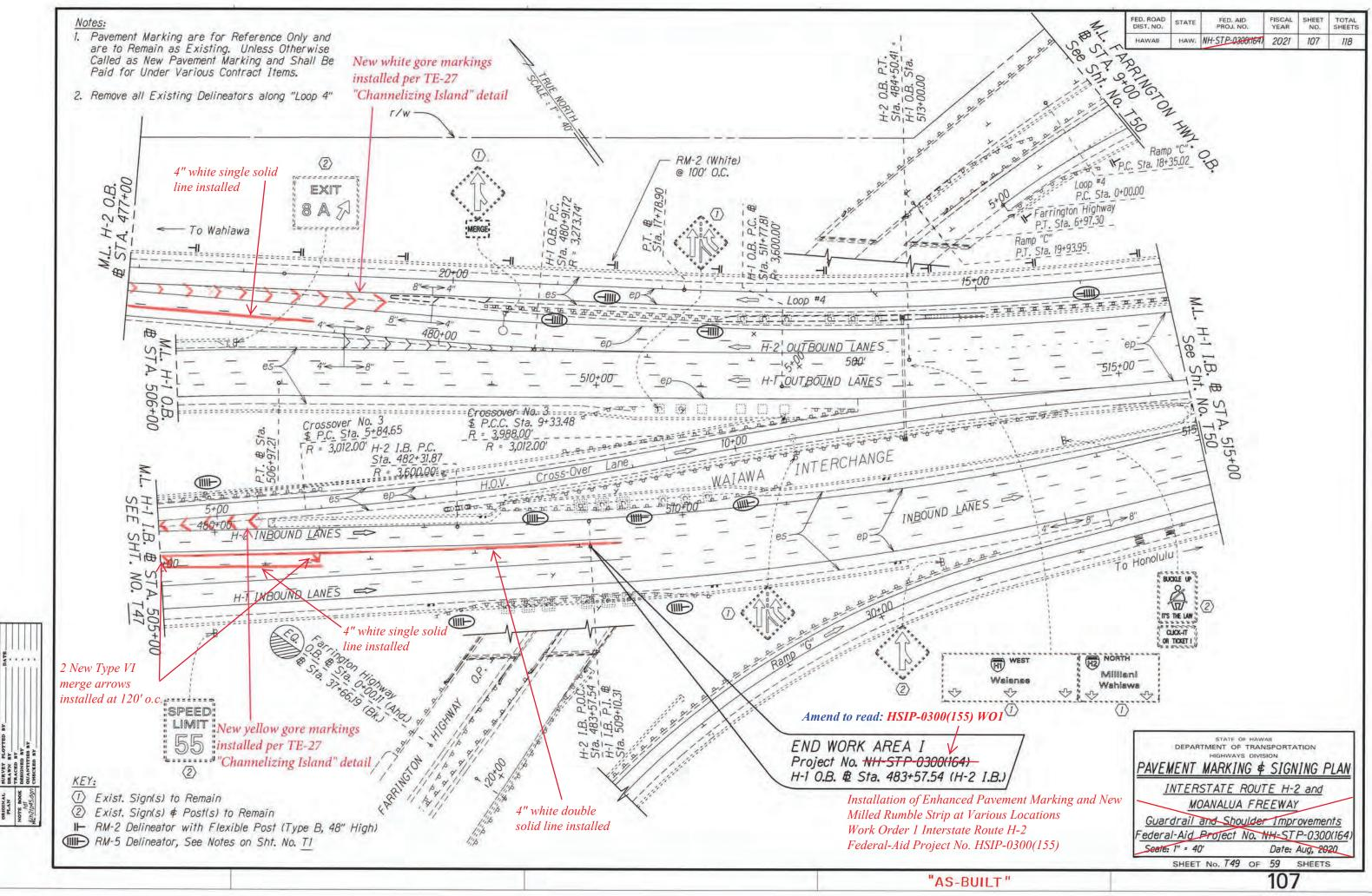
PL PL

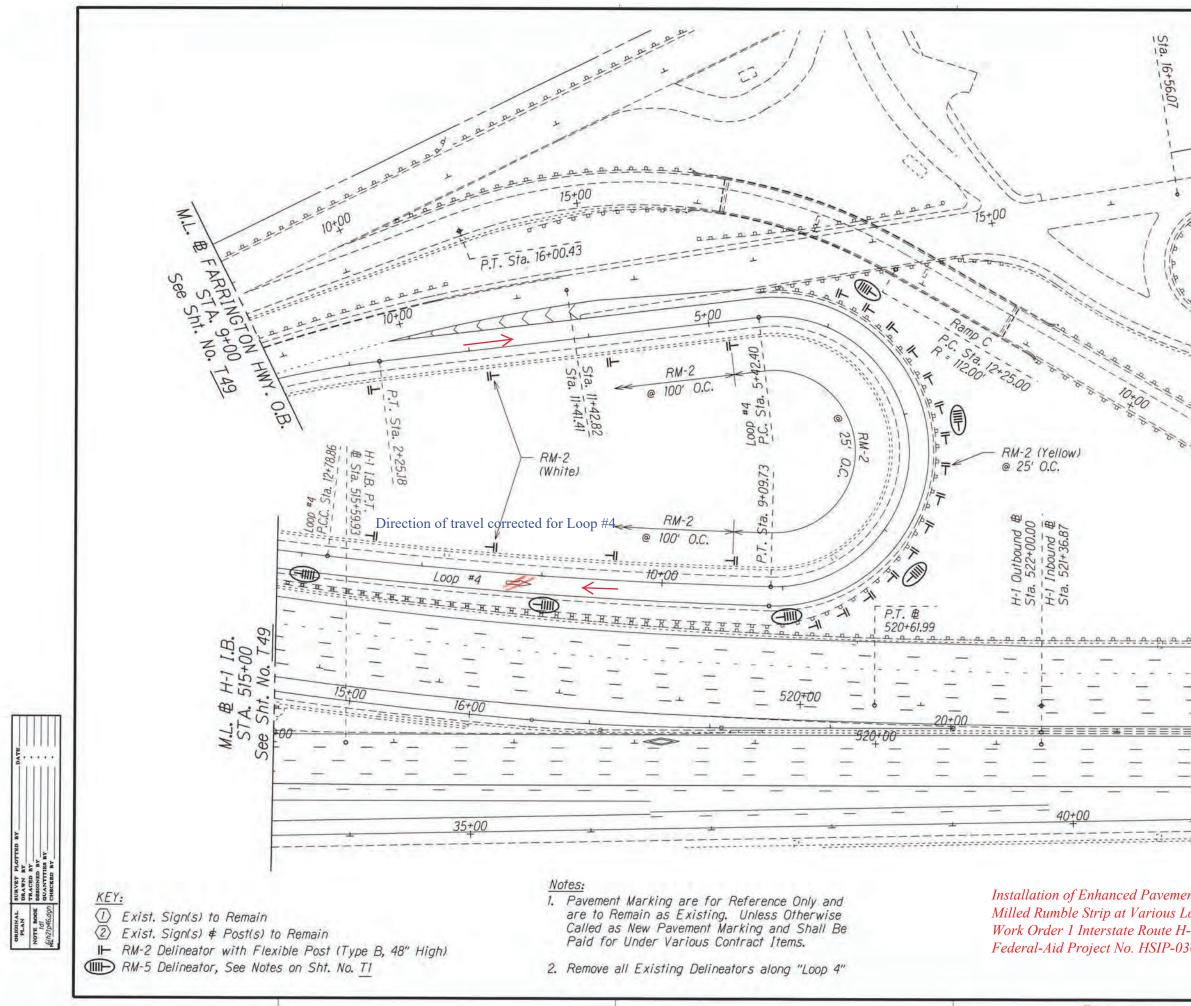




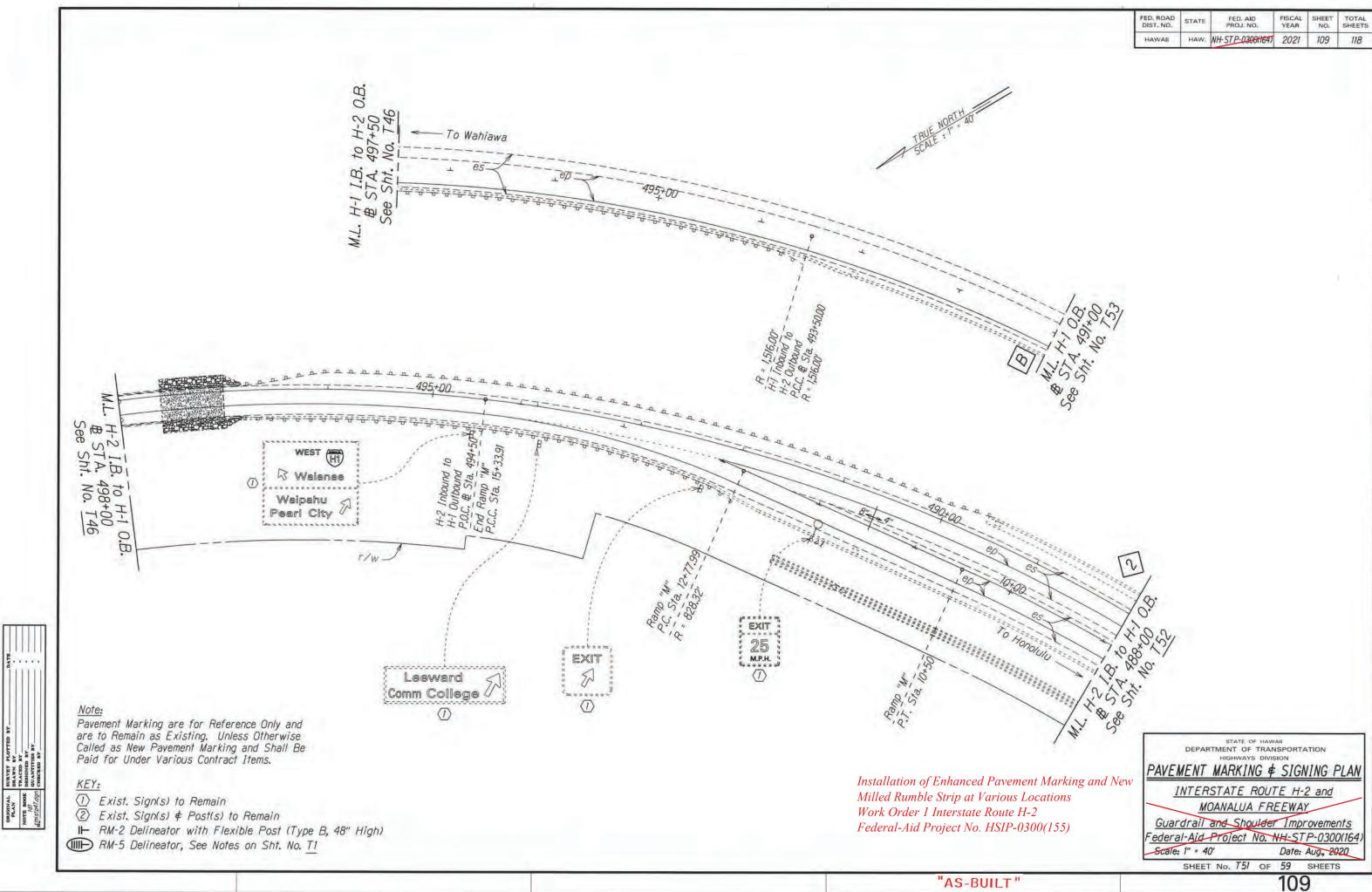
FED. ROAD DIST. NO.	STATE	FED. AID PROJ. NO.	FISCAL YEAR	SHEET NO.	TOTAL
HAWAII	HAW.	NH-STP-0300(164)	2021	106	118

STATE OF HAWAII DEPARTMENT OF TRANSPORTATION PAVEMENT MARKING & SIGNING PLAN INTERSTATE ROUTE H-2 and MOANALUA FREEWAY Guardrail and Shoulder Improvements Federal-Aid Project No. NH-ST P-0300(164 Seale: 1" = 40' Date: Aug., 2020 SHEET No. 748 OF 59 SHEETS 106

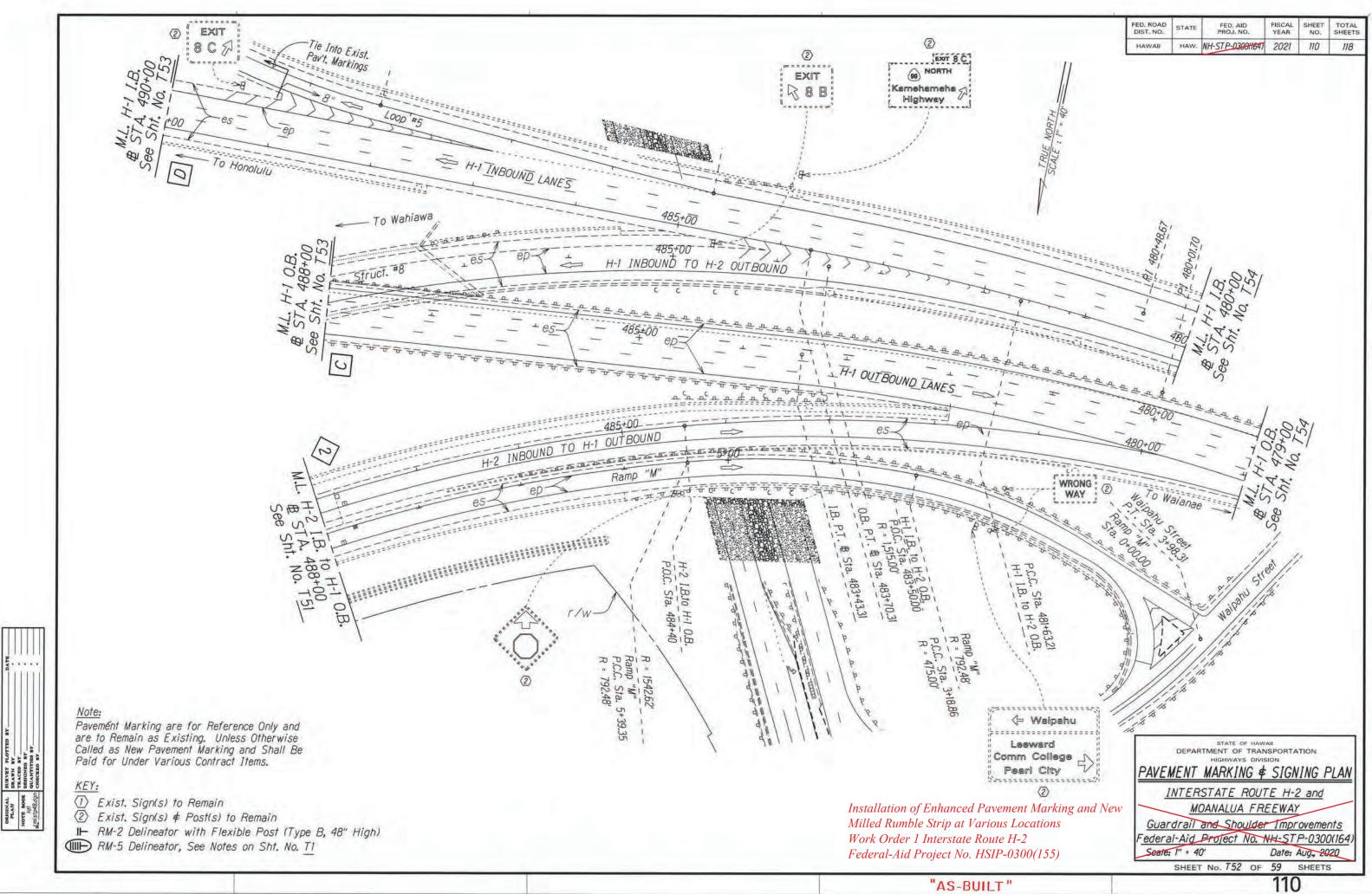


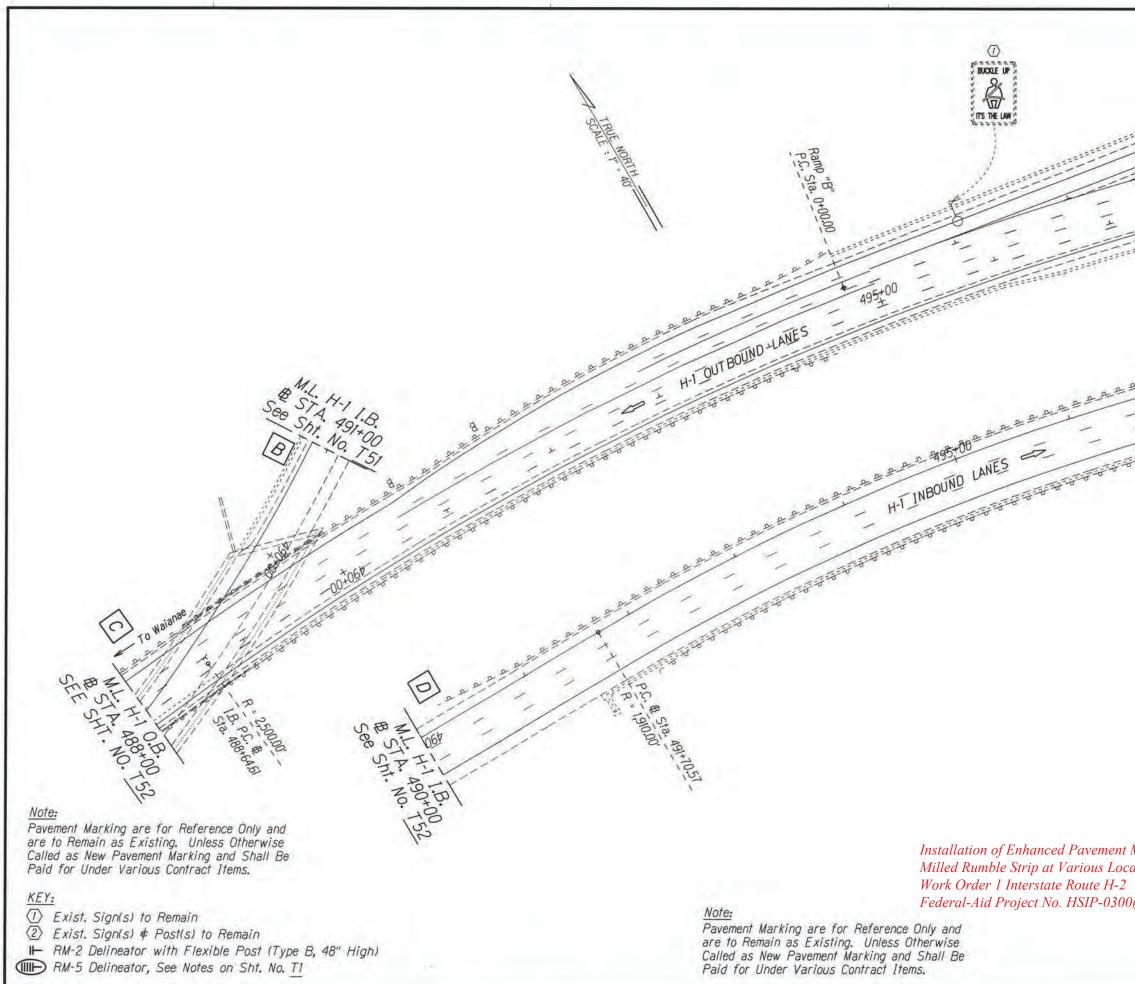


	FED, ROAD DIST, NO.	STATE	FED. AID PROJ. NO.	FISCAL	SHEET NO.	TOTAL
	HAWAN	HAW.	NH-STP-0300(164)	2021	108	118
		1				
		R. A.				
	001					
	10 10 10 10 10					
4 4 4 4 4 4 4 A	Р Р Г Г Г Г Г Г					
		441	4.4.4			
Esse	*********					
2 2		10045	32			
A A A A	4.00					
414	4.4					
4 4 4 4 4 4 4 4 4 4 4 4 4 4 4 4 4 4 4	40					
	43					
1 7						
—						
-						
	-	_	100 AND 100 - 100		-	
	DUIC		STATE OF HAWA	SPORTA		
t Marking and N	PW		MARKING \$			LAN
ocations 2		MO	DANALUA FRE	EWAY	-	_
00(155)	Federa	I-Aid	and Shoulder Project No. N			
		1" = 40		Date: A		
					SHEETS	



FED, ROAD DIST, NO,	STATE	FED. AID PROJ. NO.	FISCAL	SHEET NO.	TOTAL
HAWAII	HAW.	NH-STP-0300(164)	2021	109	118





PATR

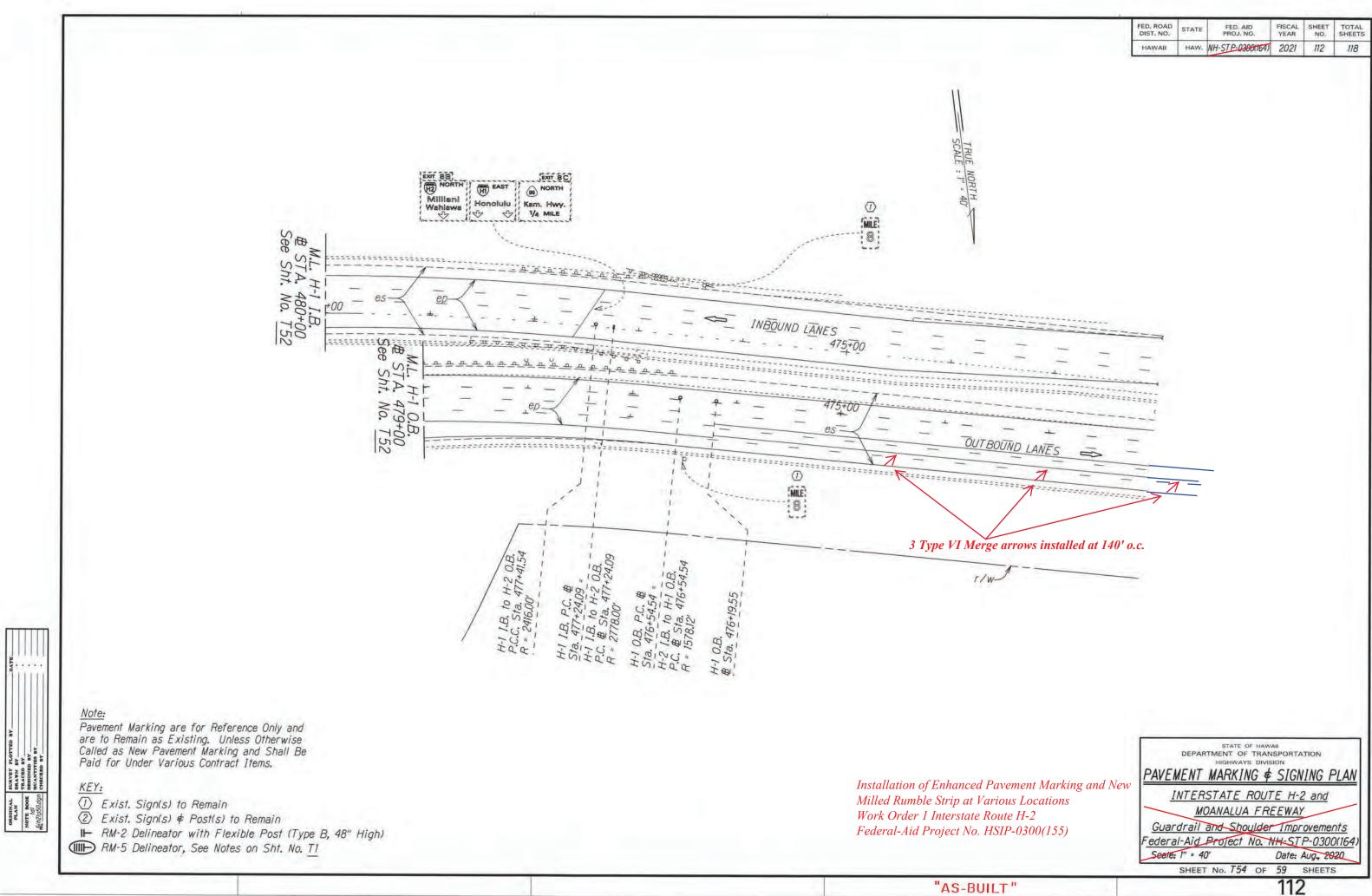
1111

SURVEY PLOTTED I DRAWN BY TRACED BY DESIONED BY OUANTITES BY

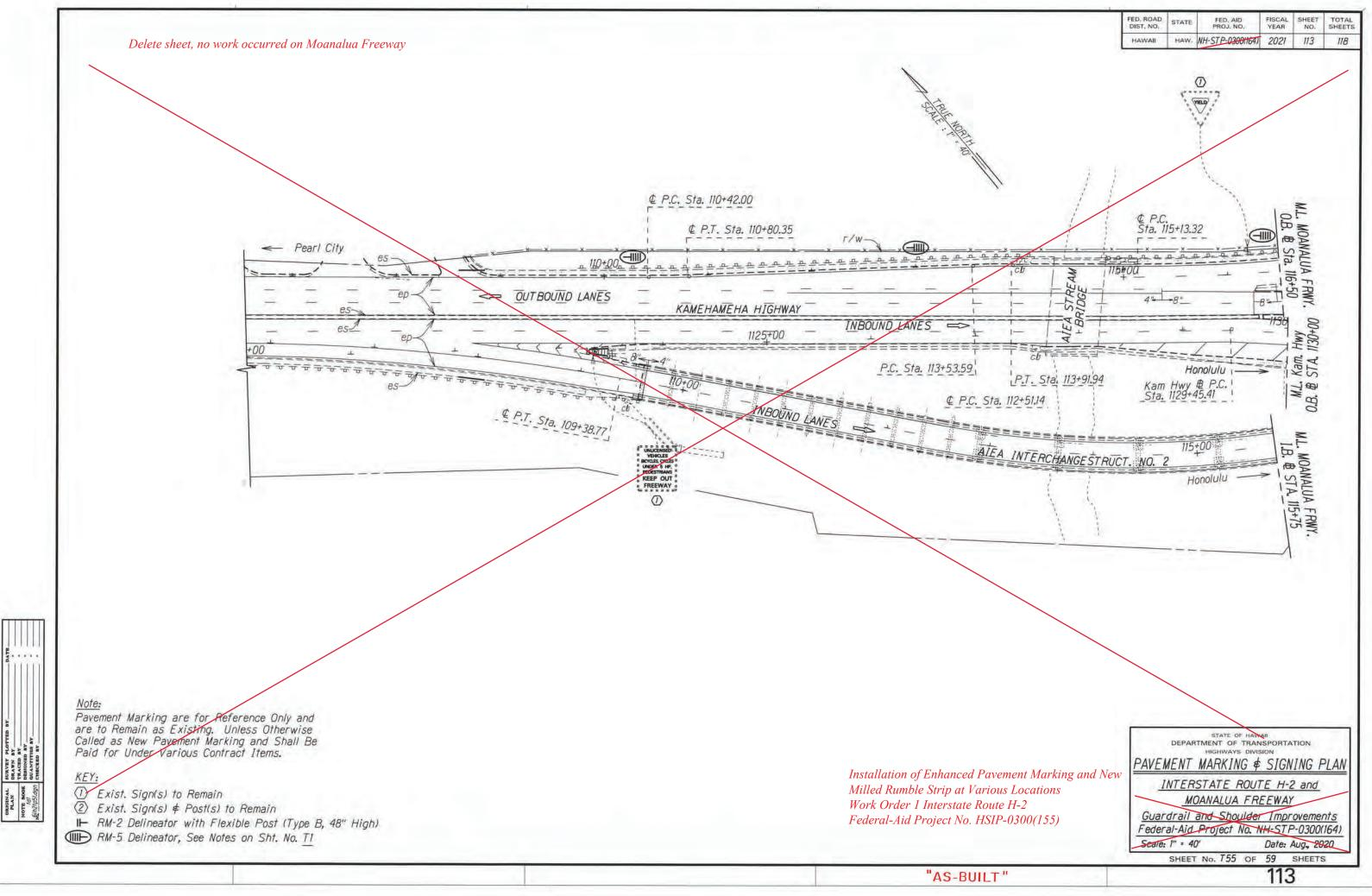
ORIGINAL PLAN NOTE BOOK 101 LOID

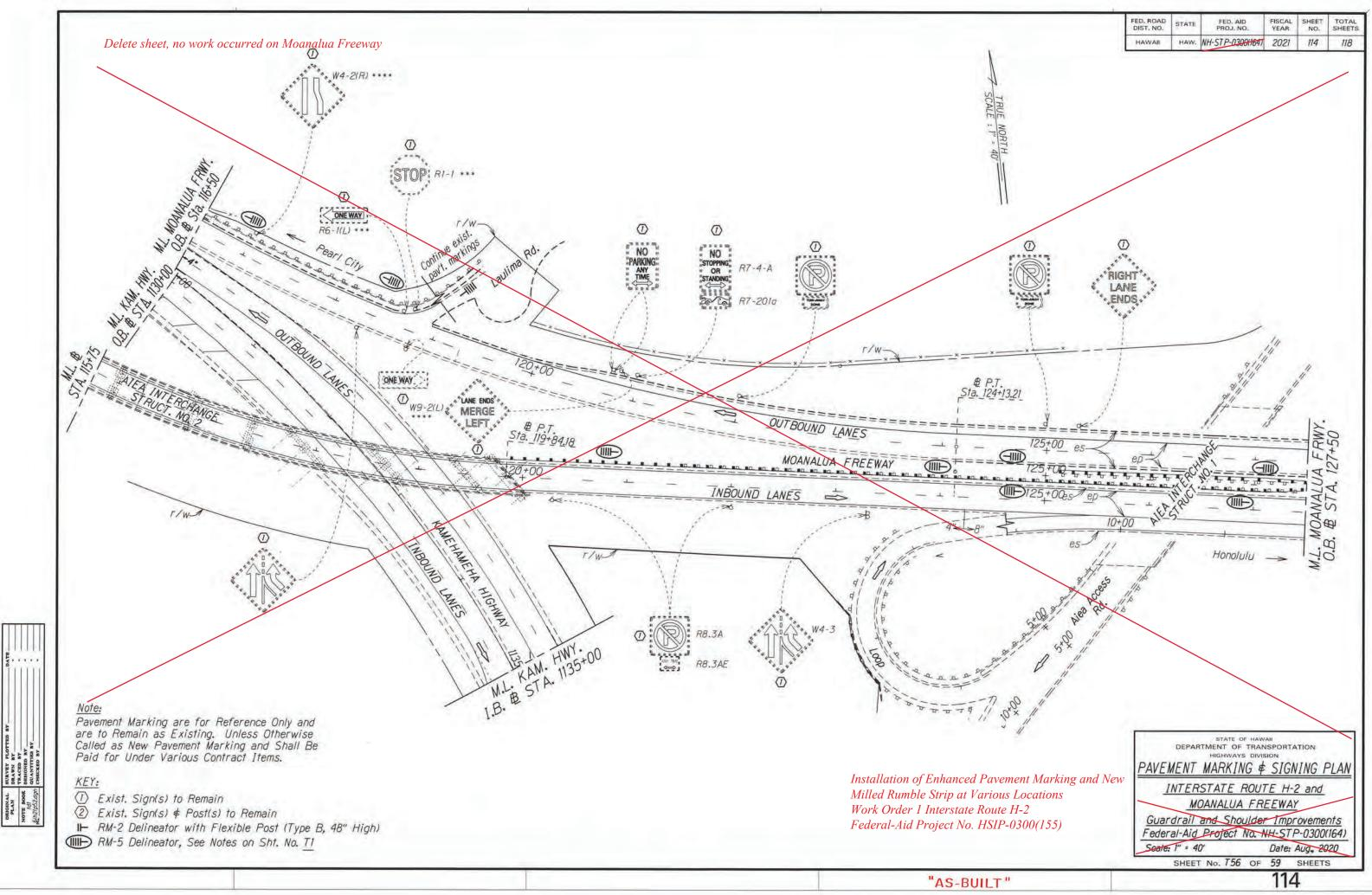
"AS-BUILT"

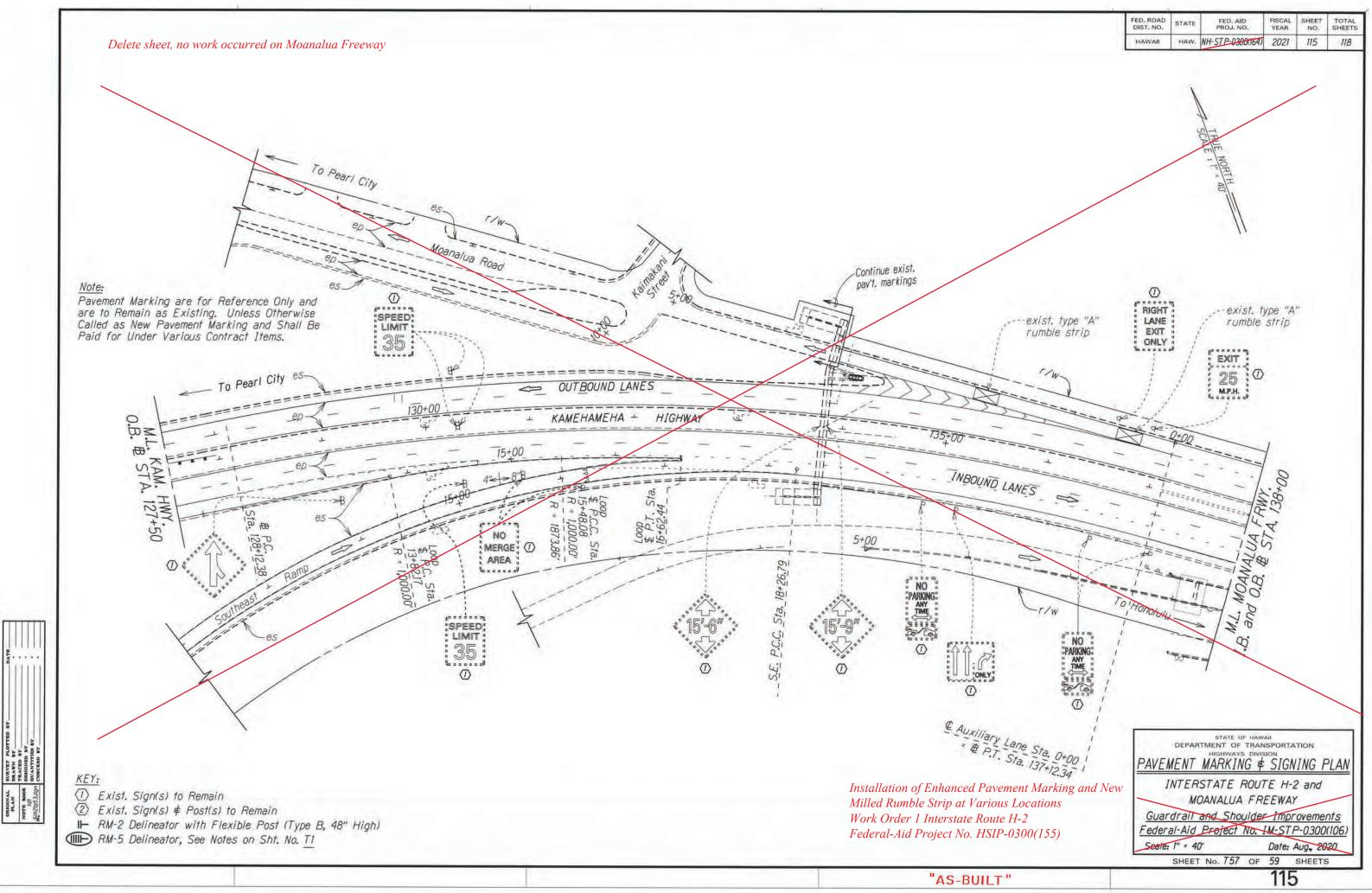
	FED, ROAD DIST, NO.	STATE	PROJ. NO.	FISCAL	SHEET NO.	TOTAL
	HAWAII	HAW.	NH-STP-0300(164)	2021	111	118
	Ĩ₩~					
	STI					
	ENT.					
	198+C					
1 1	1-10					
	A ===					
**************************************						
				15		
				See	≥ ⊕	
		13		-Ju	ST	
	A_A_A_A_A		-	-12	P I	
*******	-	1			199	-
1	111	-			101	,o
1 1		To	Honolulu	1	7	
A PARTY AND A PARTY		1				
To Bar						
	lew	DEPAR	STATE OF HAW		TION	
	DAVE		MARKING \$	ION		NAN
t Marking and N cations	PAVE	LNI	Contractory of New York			LAN
cations 2		NTEE	STATE DOUT		1 204	
cations 2			<u>OANALUA FRI</u>			_
	<u>I</u> <u>Guar</u>	M	OANALUA FRI	EEWAY	oveme	nts
cations ?	<u>Guar</u> Federa	drail I-Aid	OANALUA FRI and Shoulder Project No. 1	EEWAY Impr H-ST	oveme. P-0300	0(164)
cations	<u>Guar</u> Federa	<u>M</u> drail 1-Aid 1" = 4	OANALUA FRI and Shoulder Project No. 1	EEWAY Impr H-ST Date:	oveme	0(164) 120

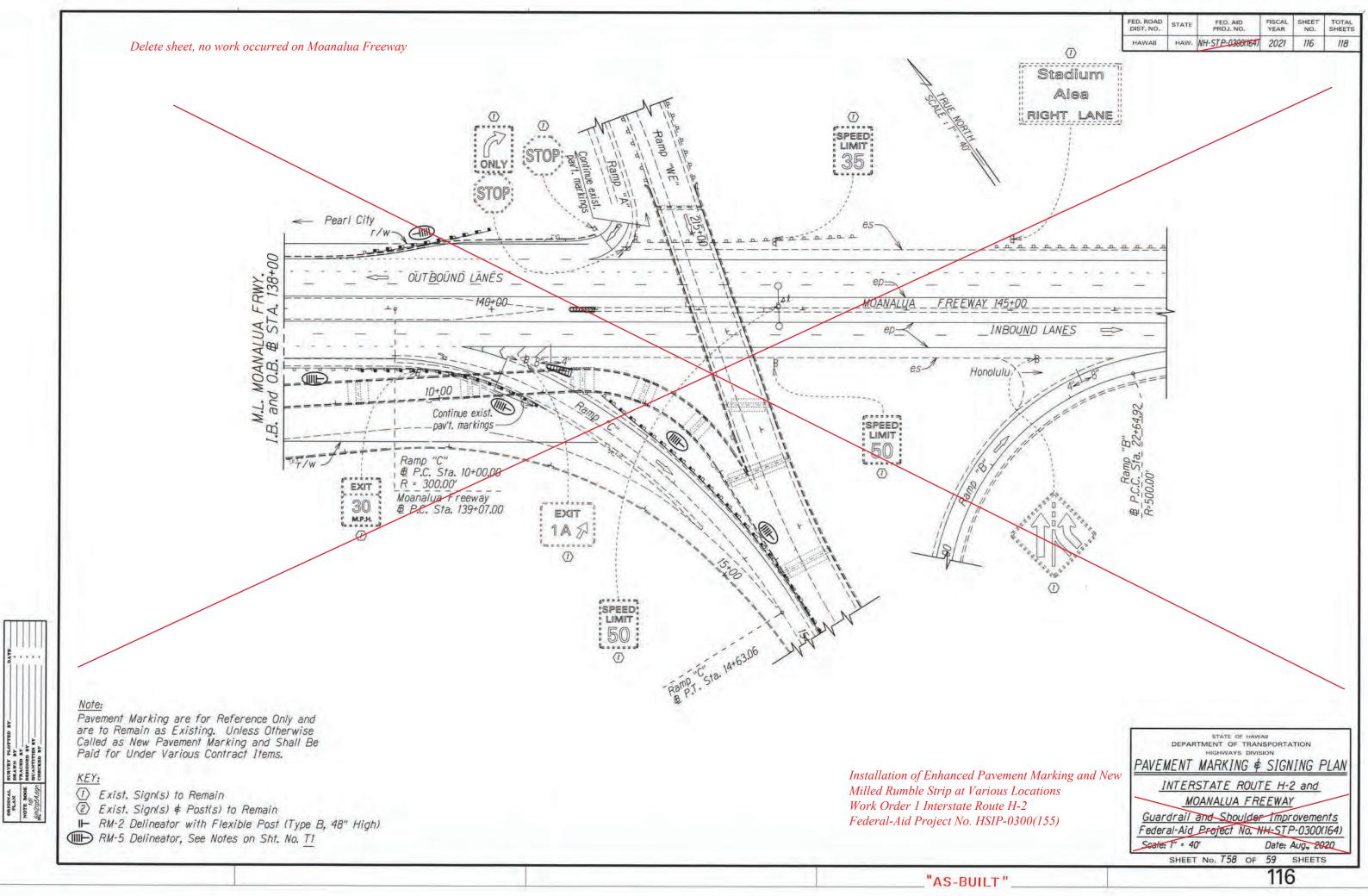


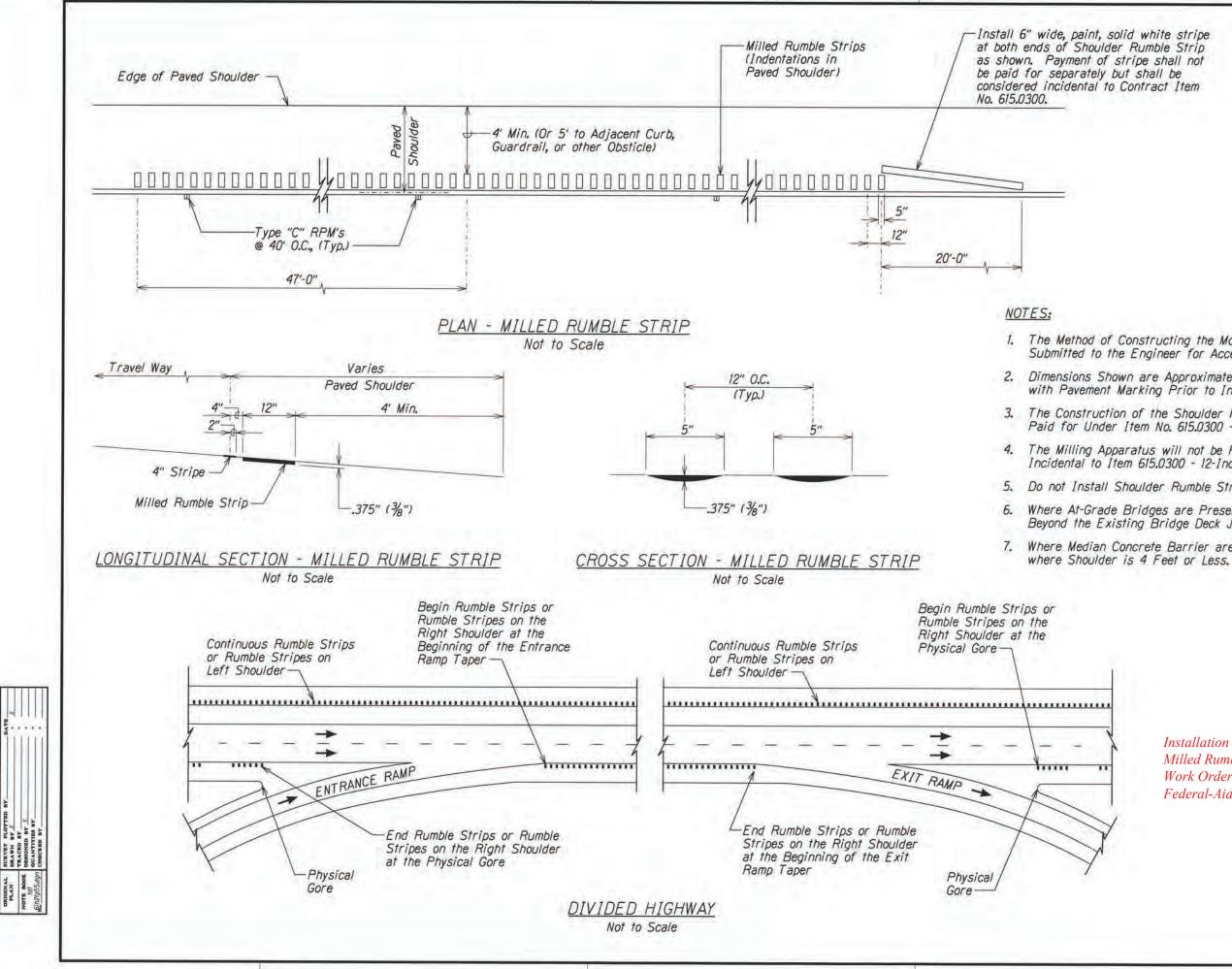
FED. ROAD DIST. NO.	STATE	FED. AID PROJ. NO.	FISCAL	SHEET NO.	TOTAL
HAWAII	HAW.	NH-STP-0300(164)	2021	112	118











FED. ROAD DIST. NO.	STATE	FED. AID PROJ. NO.	FISCAL YEAR	SHEET NO.	TOTAL SHEETS
HAWAII	HAW.	NH-STP-0300(164)	2021	117	118

1. The Method of Constructing the Modified Edgeline Milled Rumble Strip shall be Submitted to the Engineer for Acceptance Prior to the Actual Work.

Dimensions Shown are Approximate. Adjust Rumble Strip Spacing to Coordinate with Pavement Marking Prior to Installation.

3. The Construction of the Shoulder Milled Rumble Strip and shall be Paid for Under Item No. 615.0300 - 12-Inch Milled Rumble Strip, Shoulder.

4. The Milling Apparatus will not be Paid for Separately and Shall be Considered Incidental to Item 615.0300 - 12-Inch Milled Rumble Strip, Shoulder.

Do not Install Shoulder Rumble Strips on Bridge Decks.

"AS-BUILT"

Where At-Grade Bridges are Present, Rumble Strips Shall End/Begin 20 L.F. Beyond the Existing Bridge Deck Joints/Concrete Approach Slab.

7. Where Median Concrete Barrier are Prevent, Do Not Install Rumble Strips

Installation of Enhanced Pavement Marking and New *Milled Rumble Strip at Various Locations* Work Order 1 Interstate Route H-2 Federal-Aid Project No. HSIP-0300(155)

DEPARTMENT OF	TRANSPORTATION S Division
SHOULDER MILLED R	UMBLE STRIP DETAIL
FOR INTERSTATE	S AND FREEWAYS
INTERSTATE ROUTE H-2	and MOANALUA FREEWAN
	older Improvements No. NH SIP-0300(164)
Scale: 1" = 40'	Date: Aug., 2020
SHEET No. 759	OF 59 SHEETS
	117