	INDEX TO DRAWINGS					
SHEET NO.	DESCRIPTION					
1	TITLE SHEET					
2	STANDARD PLANS SUMMARY					
3 – 12	GENERAL AND UTILITY NOTES					
13 – 15	TYPICAL SECTIONS					
16 - 26	PLAN (1)					
27 – 36	SPOT ELEVATION PLAN (2)					
37 – 44	ROADWAY DETAILS					
45 – 58	CURB RAMP PLAN AND DETAILS					
59 – 73	DRAINAGE PLANS AND PROFILES					
74 – 86	EROSION CONTROL PLAN,					
	NOTES AND DETAILS	-				
87 – 99	TRAFFIC SIGNAL PLAN AND DETAILS	3				
100 - 107	UTILITY PLAN					
108 - 120	UTILITY RELOCATION PLAN AND PROFILE	4				
121 – 145	ELECTRICAL PLAN AND DETAILS 5					
146 – 155	SIGNING AND PAVEMENT MARKING					
· · ·	PLAN, NOTES AND LEGEND					
156 – 168	TRAFFIC CONTROL PLAN AND DETAILS					
169 – 200	STRUCTURAL PLAN, NOTES AND DETAILS					
201 – 210	BORING LOGS					
211 - 230	CROSS SECTIONS					
Sheet Nos. 10.0.20S-1;20C.0. 28S-1						
C.O. 29S-1; C.O 33S-1; ③C.O. 91S-1 &						


C.O. 92S-2; C.O. 94S-1 thru S-6; ④C.O.

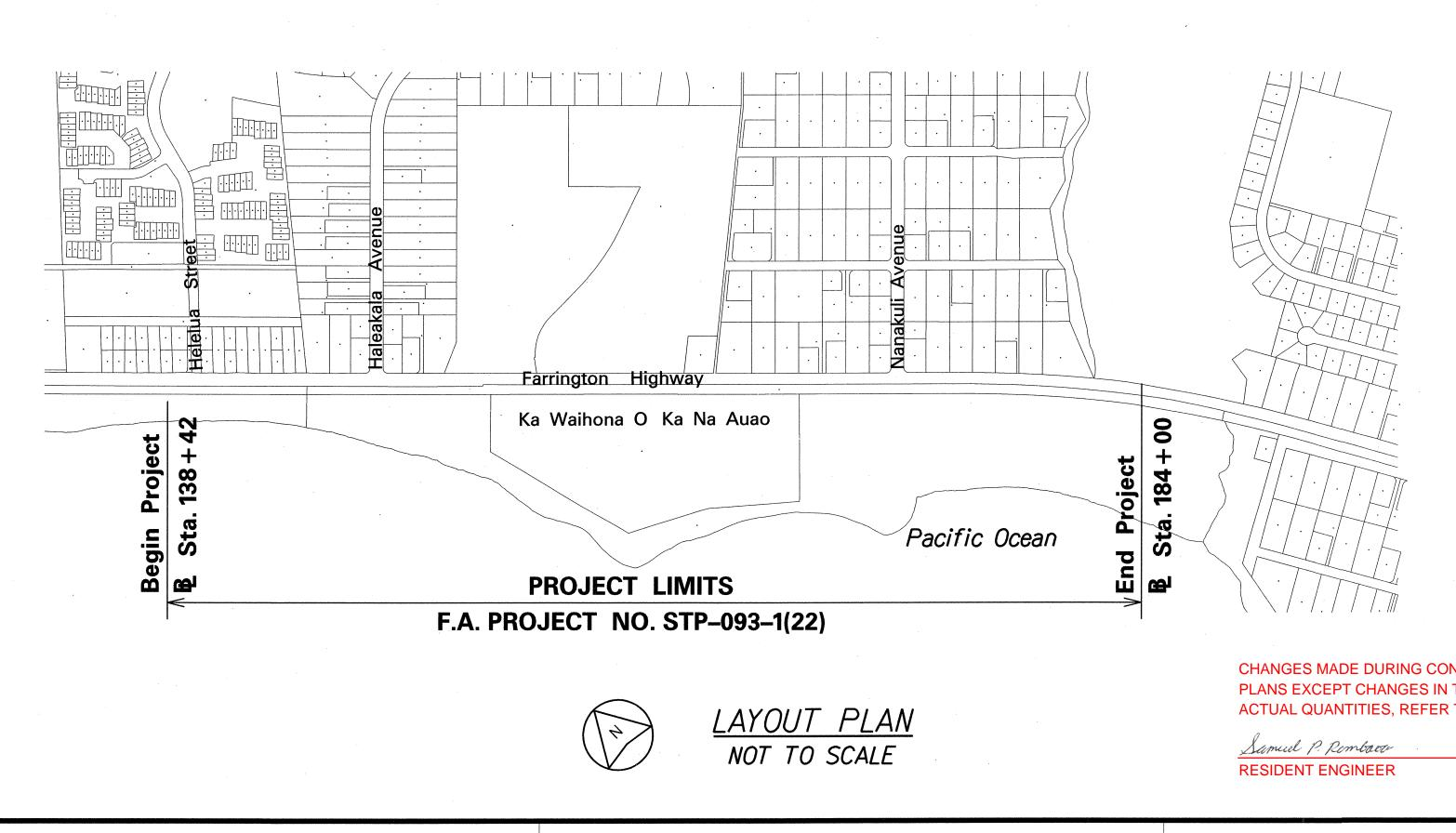
110S-1; C.O. 112S-1 thru S-3; C.O. 120S-1;

5 C.O. 145S-3, are Supplementary Sheets

to this Project. Total Sheet Count After

"As-Built" Posting 248 Sheets.





STATE OF HAWAII

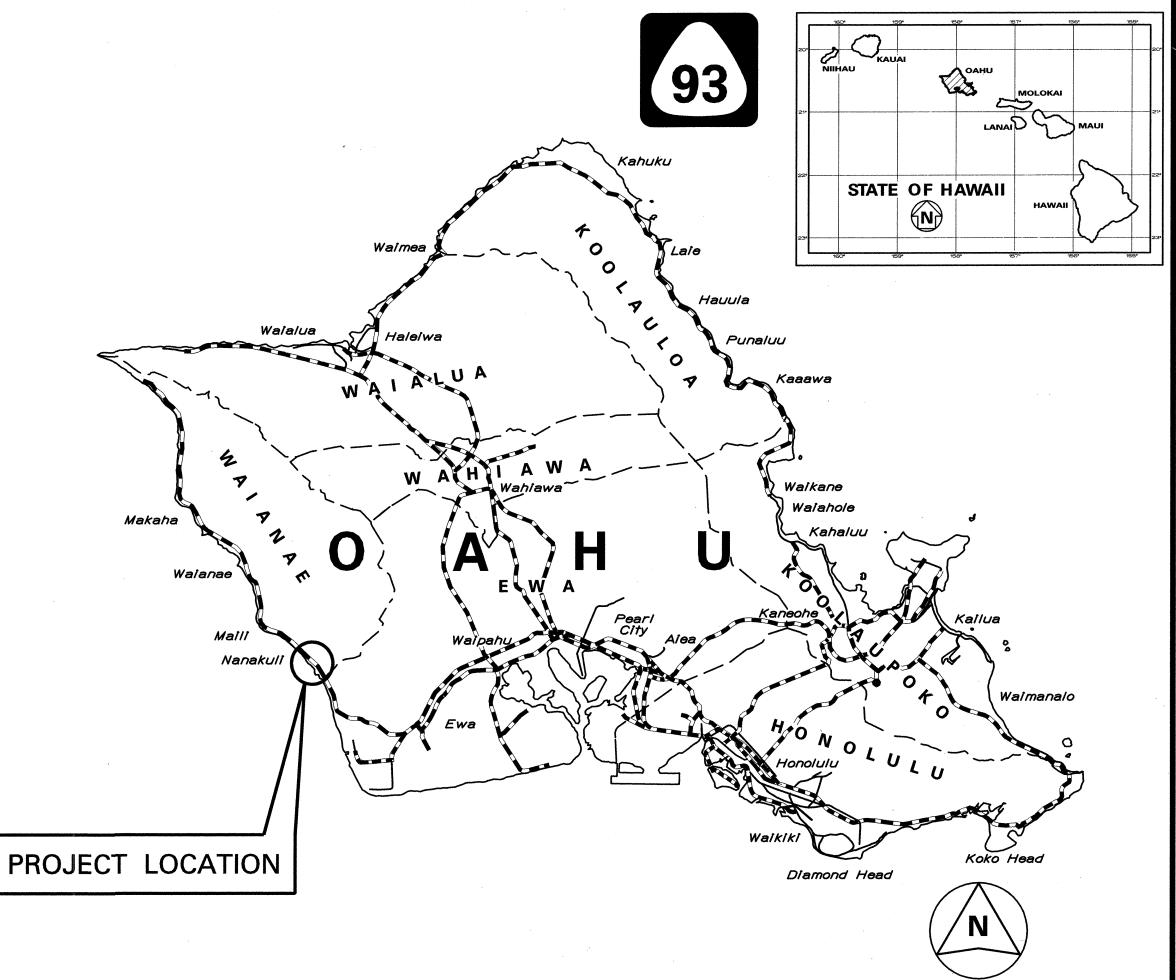
DEPARTMENT OF TRANSPORTATION HIGHWAYS DIVISION

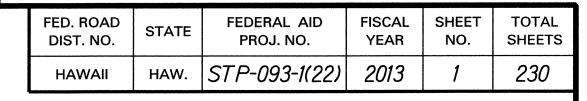
HONOLULU, HAWAII



FARRINGTON HIGHWAY INTERSECTION IMPROVEMENTS AT NANAKULI AVENUE AND HALEAKALA AVENUE FEDERAL-AID PROJECT NO. STP-093-1(22)

DISTRICT OF WAIANAE ISLAND OF OAHU





FEDERAL AID PROJECTS PREVIOUSLY CONSTRUCTED OR UNDER CONSTRUCTION

SCALE IN MILES

MILE POST 4.85 TO MILE POST 5.64



ADŢ	- (201	0)	0	0	•	•	o		39977
ADT					0					50533
DHV										3537
D_{τ}										48/52 4,99
1 T24		e c							0.	4.78
1 24 V				`				0	0	45 MPH

CHANGES MADE DURING CONSTRUCTION HAVE BEEN INCORPORATED ON THESE PLANS EXCEPT CHANGES IN THE ORIGINAL THEORETICAL QUANTITIES. FOR ACTUAL QUANTITIES, REFER TO PROJECT LEDGER AND/OR COMPUTATION BOOK.

Jul 18, 2022 DATE

DEPARTMENT OF TRANSPO STATE OF HAWAII	
APPROVED:	
Thim L. Jaluati	7/24/13
FOR DIR. OF TRANSPORTATION	DATE