
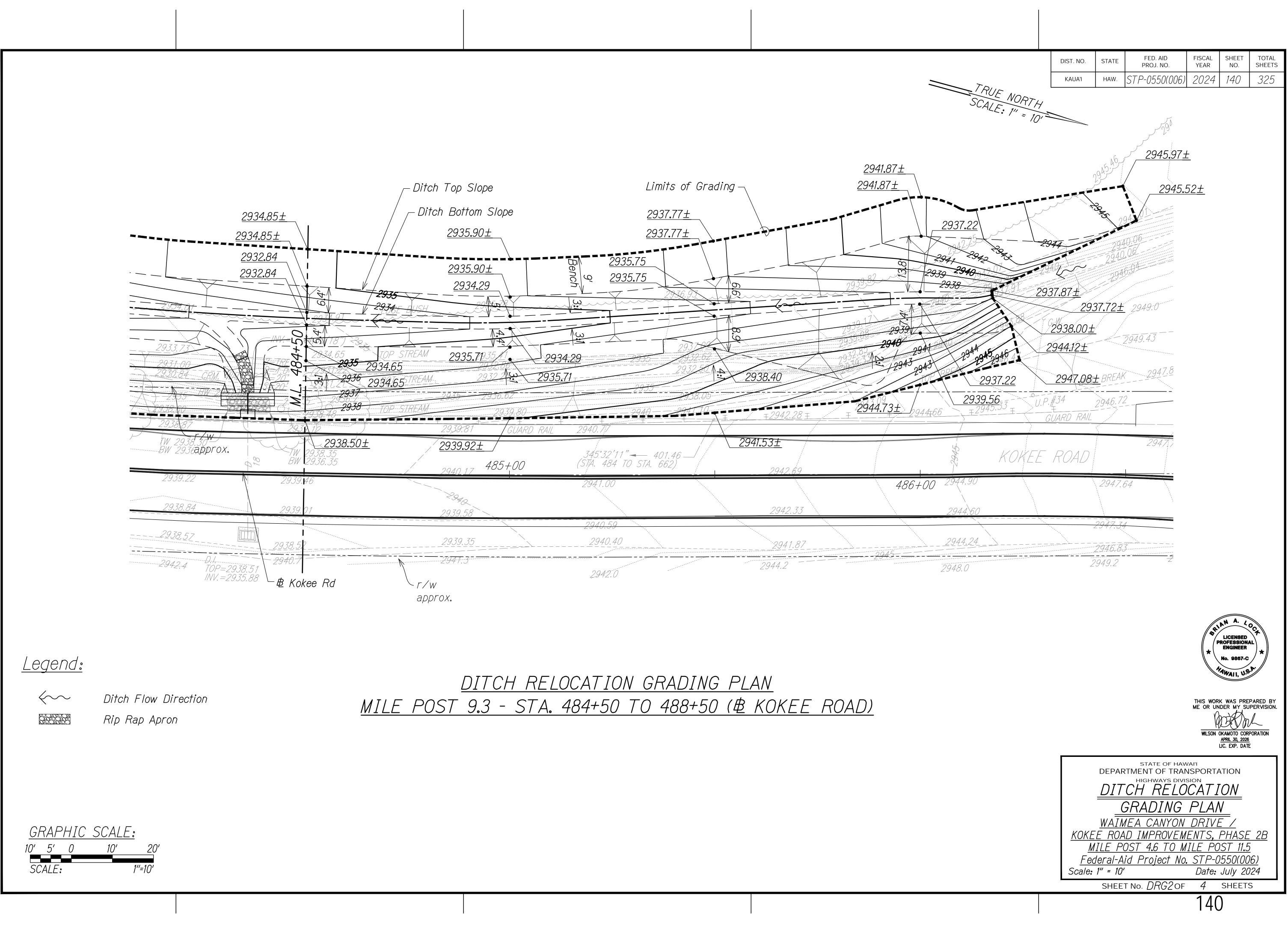

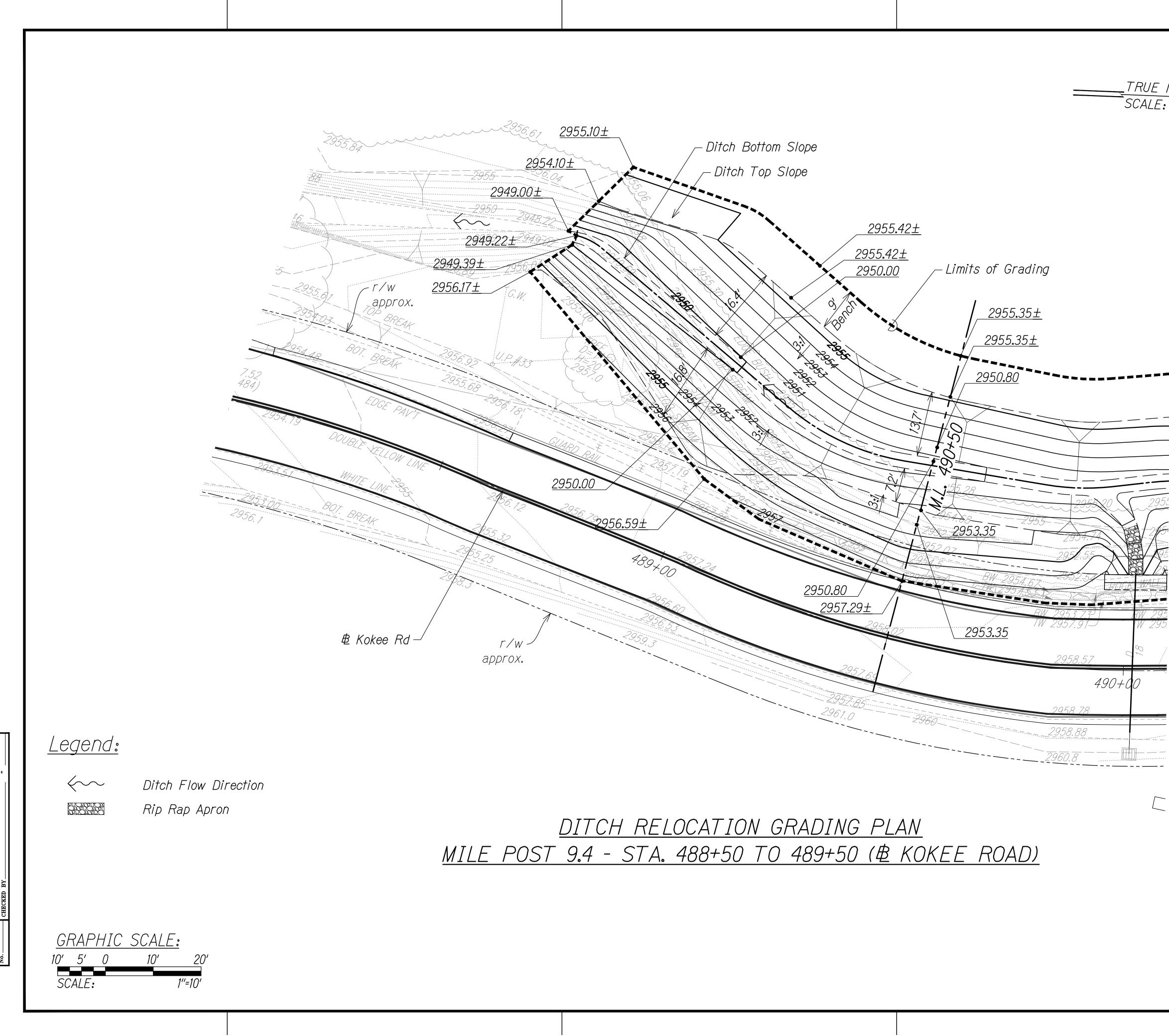


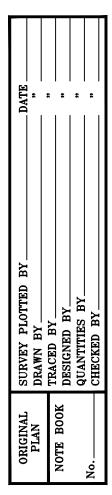
	DIST. NO.	STATE	FED. AID PROJ. NO.	FISCAL YEAR	SHEET NO.	TOTAL SHEETS
	KAUA'I	HAW.	STP-0550(006)	2024	139	325
TRUE NORTH SCALE: 1" = 10						



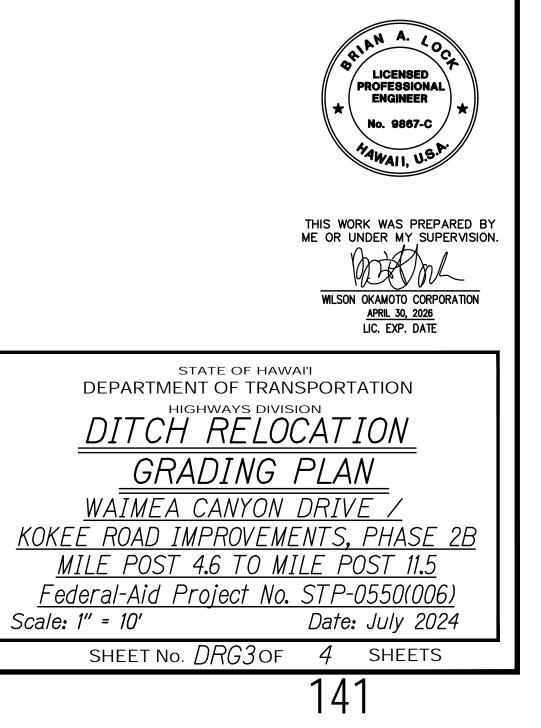


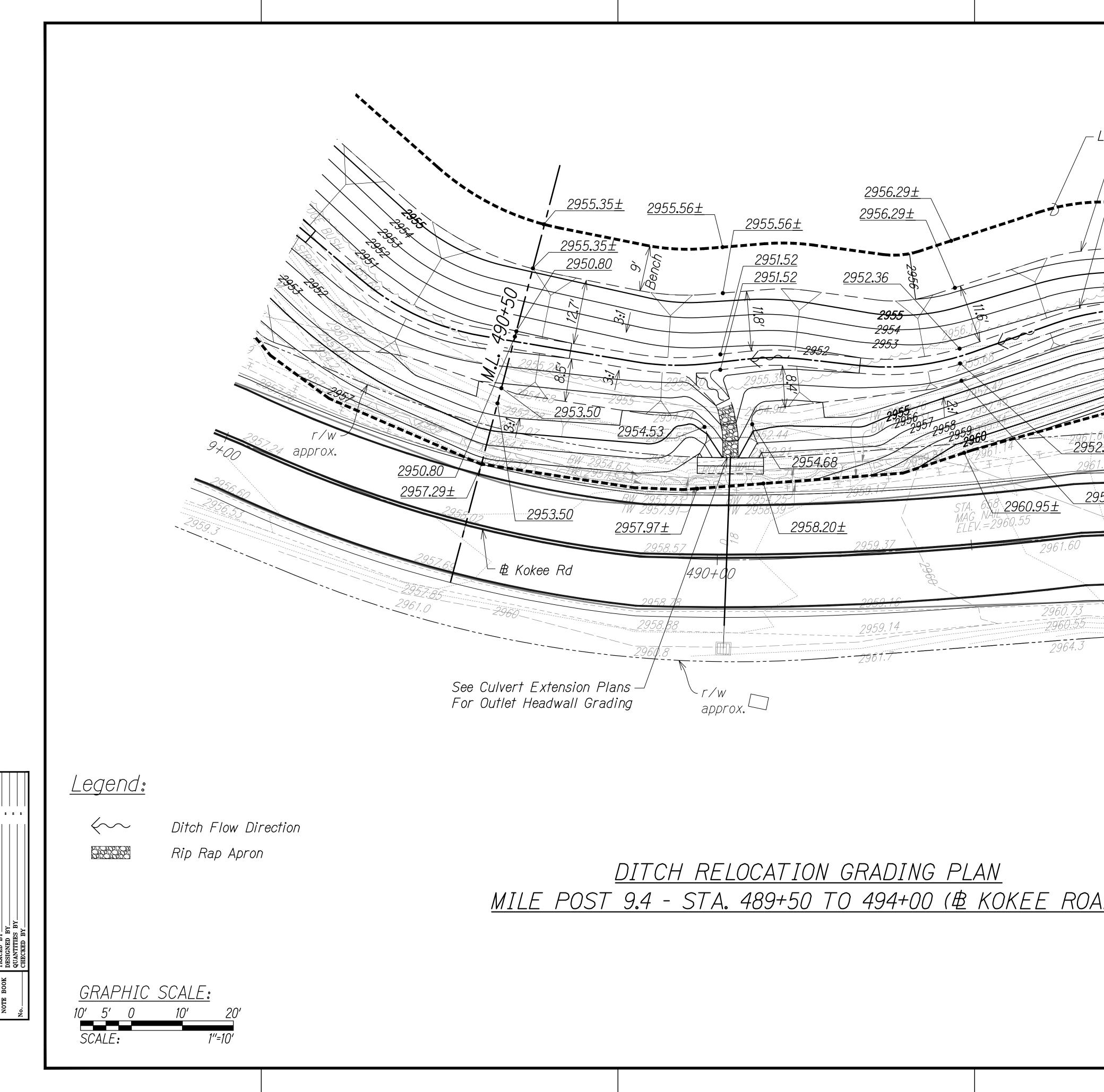







	DIST. NO.	STATE	FED. AID PROJ. NO.	FISCAL YEAR	SHEET NO.	TOTAL SHEETS
	KAUA'I	HAW.	STP-0550(006)	2024	141	325
<i>TRUE NORTH</i> SCALE: 1" = 10'						







	DIST. NO.	STATE	FED. AID PROJ. NO.	FISCAL YEAR	SHEET NO.	TOTAL SHEETS
	KAUA'I	HAW.	STP-0550(006)	2024	142	325
	<u> </u>	RTH				
Limits of Grading	SCALE: /"	= 10'				
_ Ditch Top Slope						
Ditch Bottom Slope	<u>2956.78±</u>					
7	<u>2956.78±</u>					
	<u>2956.78±</u> E BUSH 2953.39					
2956.78	<u> 2953.39</u> <u> 2956.39±</u>					
2956.54						
2955.84 -2955 -7956.5	307. STREAM					
2952.24 -29575 10	2953.51± 2953.50±					
2956-5-7953 2956-5-7953 2967-2963-2964						
2953.39	2966.63± 7=60 0+ ^{2967.3}					
2965.60						
2959.54	 88					
53.32	2965					
491+00						
	2005 T					
	2963.43					
- <u>2965</u>						
				A A	AN A. LICENSED	OCT
					PROFESSION ENGINEER No. 9867-C)*
					YAWAII, U.S	
				THIS WOR	K WAS PRE	PARED BY
				ME OR UN	NDER MY SL	
					OKAMOTO COR APRIL 30, 2026 LIC. EXP. DAT	<u>}</u>
<u>ND</u>			STATE OF HAW			
			HIGHWAYS DIVIS	SION		
			GRADING	PLA	V	
	КОК		<u>MEA CANYON</u> Ad Improvem			E 2B
		MILE P	OST 4.6 TO M Nid Project No.	ile po)ST 11.5	2
		: 1" = 10) (Date:	July 20	024
		SHEE	t no. <i>DRG4</i> 0f	4	SHEET	5
	I			172	_	